TABLE OF CONTENT

S/N	CHAPTER	PAGE
1.0	Preface	vi
2.0	National Anthem	1 – 2
2.1	National Pledge	2
2.2	Oyo State Anthem/Map of Oyo State	3-4
3.0	Brief on Oyo State	5
3.1	History and Geography	5-11
3.2	Location	12
3.3	Few Notable Oyo State Indigenes	12 – 13
3.4	Climate and Vegetation	13 – 16
3.5	Population	16 - 19
3.6	Culture and Tourism	19 - 21
3.7	Brief on Some Tourist Attraction Centres in Oyo	21 - 32
	State	
3.7.1	Cultural Activities Associated with Oyo People	33 - 43
3.8	Agricultural Products in the State	43 – 46
3.9	Forestry Activities	46 – 48
3.10	Veterinary Activities	49 – 51
3.11	Tree Crops Development	51 – 52
3.12	List of Moribund Companies/Industries	53 – 57
3.13	Hotels, Guest Houses, Restaurants and Event	57 – 61
	Centres	
3.14	Banks And Their Address	61 – 72
3.15	Mineral Resources	73 - 75
3.16	Summary of Mineral Resources in Oyo State	75
3.17	Information, Youth and Sport	76 – 78
3.18	Oyo State Motor Vehicle Identification Code	79 – 81
	Numbers	

3.19	Names of Past Governors/Administrators in Oyo State	81 – 83
3.20	List of Past Head of Service in Old and New Oyo State	83 – 85
3.21	Justice	85
3.22	List of Retired Chief Judges	85
3.23	List of Local Government Areas and Local Council Development Area	86 – 87
3.24	Education	88
3.24.1	WAEC Result in the last fourteen (14) Years, Analysis for Public and Private Schools	88 – 89
3.25	Tertiary Institution in Oyo State	89
3.25.1	Public and Private Educational Institutionals Classified by Local Government	90 - 93
3.26	Number of Health Facilities By LGAs and Ownership in Oyo State	94-95
3.27	Name of Present Commissioner in Oyo State with their Portfolio as at May 29, 2019	95 – 96
3.28	Oyo State Owned Health Facilities, Hospitals, Clinic, Health Institutions, Medical Centres, Emergency/Casual Centre	97-102
3.29	Lands and Housing, List of Sites, Lands and	102 –
	Buildings Available In the State	106
3.30	Flood Events in Ibadan City	106
3.31	Environment	107 - 109
	(i) Infrastructure Sewage	
	(ii) Sewage Handling in the State	
	(iii) Cost of Sewage Processing	

MAPS, TABLES AND FIGURES

SERIAL	NAMES	PAGE
NO		
1	Map of Nigeria	1
2	Map of Oyo state	3
3	Average daily minimum and maximum	15 - 16
	Temperature	
4	Distance of Local Governments to	15 – 16
	Secretariat, Ibadan	
5	Population	17 – 19
6	List of Tourists centre and their Local	19 – 21
	Government	
7	Bower's Tower	25
8	Ado- Awaye suspended lake	27
9	Old Oyo national park	30
10	Agbele Rock formation	31
11	The wonderful giant Tortoise, Ogbomosho	32
12	Irefin Palace, Ibadan	33
13	Dundun talking Drums	35
14	Gelede masks	35
15	Egungun masquerades	37
16	Blacksmith	39
17	Tie and Dye	40
18	Cloth Weaving at Iseyin and Ogbomoso	41
19	Wood Carving	42
20	Agricultural Zones and Local Government	44 - 45
	Areas in Oyo State	
21	Engineering Services (Farm Settlement)	46
22	Forest Reserves, Fuel Wood and Pole	48
	Plantation	
23	Veterinary Hospitals and Clinics in the state	49 – 51

24	Nurseries of Tree crops and Horticultural seedlings	51
25	List of Government Tree Crop Plantations in Oyo state	52
26	Location of the State Reticulated Dams	53
27	Hotels, Guest Houses, Restaurants and Event Centres By Zone	57 – 61
28	List of Banks in Oyo State	61 – 72
29	Mineral Resources By Local Government	73 – 74
30	Oyo State Motor Vehicle Identification Code Numbers	79 – 81
31	Name of Past Governors/Administrators in Oyo State	81 - 83
32	List of Past Head of Service in Old and New Oyo State	83 – 85
33	List of Retired Chief Judges with Date	85
34	List of Local Government Areas/Local	86 - 87
	Development Council Areas and their	
	Headquarters in Oyo State	
35	Analysis of WAEC Result for Public and	88 - 89
	Private Schools in Oyo State 1999 - 2015	
36	Number of Health By LGA and Ownership in	94 – 95
	Oyo State	
37	Name of the Current Commissioners in Oyo	95 - 96
	State with their Portfolio	
38	Oyo state Owned Health Facilities: Hospitals,	97 - 102
	Clinics, Health Institutions, Medical Centres,	
20	Emergency/Causality Centres By LGA	101 100
39	Profile of State-Owned Investment Assets	104-106
40	Flood Events in Ibadan City	106
41	List of All Non-Hazardous Solid Waste Disposal Sites	107

42	List of All Hazardous Solid Waste Disposal	108
	Sites	
43	Hazardous Waste Transport Company	108
44	List of Sewage Treatment Facilities	109

PREFACE

his is the maiden edition of this publication "Oyo State at a glance". This book is produced to serve as a guide for information on Oyo State. It is very useful for foreigners who are anxious to know the potentials of both materials and human endowed the State. Also, some data would be found useful for students in secondary schools and higher institutions of learning including Researchers for thesis writing, projects and programs.

The information contained in this all encompassed publication are sourced from various agencies of government, research institutes as well as internet.

It is noteworthy to appreciate the agencies of Government that assisted in the collation of data that form major instrument of this publication. It is anticipated that Ministries and extra-Ministerial Departments not featured in this edition will endeavor to make information available for subsequent editions.



NATIONAL ANTHEM

Arise, O compatriots,

Nigeria call obey,

To serve our fatherland

With love and strength and faith,

The labour of our heroes past

Shall never be in vain, To serve with heart and might, One nation bound in freedom, Peace and unity.

Oh God of creation, direct our noble cause, Guide our leader's right, Help our youth the truth to know In love and honesty to grow, And living just and true, Great lofty heights attain To build a nation where peace And justice shall reign.

NATIONAL PLEDGE

I pledge to Nigeria my Country, To be faifthful, loyal and honesty, To serve Nigeria with all my strenght, To defend her unity, her uphold, her honour and glory,

So help me God.

MAP OF OYO STATE



ASIWAJU NI WA! PACESETTERS WE ARE

Asiwaju ni wa, Asiwaju ni wa Asiwaju ni wa, Asiwaju ni wa Ipo Asiwaju Leledumare fun wa ni'pinle Oyo

Ipinle Oyo e je ka segiri Omo Oyo ka te pa wa moʻse Ka baʻra wa sododo Ka sohun to to, to dara nigba gbogbo, nibi Gbogbo fun ipinle Oyo

Ko ni rehin o loju mi ko ni rehin o Ko ni rehin o nigba temi ko ni rehin o Emi a sohun to to, to dara nigba gbogbo Nibi gbogbo fun ipinle Oyo

Asiwaju ni wa, Asiwaju ni wa Asiwaju ni wa A...... Siwaju ni waaaa!!!

BRIEF ON OYO STATE

Oyo State, which bears the sobriquet "the Pace-Setter State", came into existence consequent upon States creation exercise embarked upon since Nigeria's independence in 1960.

Going down memory lane, Western Region was one of three Regions created by Macpherson Constitution of 1954 which introduced a high level of autonomy for the regions. Western region which was led by the late sage Chief Obafemi Awolowo as the first Head of Government and later Premier became self-governing in 1957 as a prelude to political independence of the country in 1960.

In 1963, the Mid-Western Region consisting of the present Edo and Delta States was excised from the region. Also in the 1967 State creation exercise, Western Region was renamed Western State. Furthermore, during the 1967 States creation exercise, both Ondo and Ogun States were carved from the Western State and what remained of the State was named OYO STATE.

In another nationwide State creation in 1991, Osun State was carved out of the old Oyo state. Ibadan, reputed to be the largest indigenous city in Africa, South of Sahara, has been the capital and Centre of Administration since then. Oyo State, popularly referred to as the "Pace Setter" is one of the constituent 36 States of the Federal Republic of Nigeria,

Brigadier, now Major-General David Medaiyese Jemibewon (rtd) was the first Military Governor of the State (1976-1978). His successor, Colonel, now Major Paul C. Tarfa, rtd (July, 1978- Sept., 1979) midwived the transition to civil rule which ushered in the Second Republic on October 1, 1979.

Late Chief Bola was the first Executive Governor, 1979-1983. He was succeeded by Chief Victor Omololu Olunloyo, who was the second Executive Governor between October 1, 1983 and December 31, 1983. His tenure was truncated by the military take-over on December 31, 1983.

On 4th January 1984, Colonel (now Major-General Oladayo Popoola, rtd) came in as the Military Governor of the State. In September 1985, he passed the baton to Colonel, now Brigadier General Adetunji Idowu Olurin (rtd). It was the turn of late Colonel (later Brig. General) Adedeji Sasaenia Oresanya, who was sworn-in on 27th July, 1988.

On 3rd September, 1990, late Colonel, later Major-General AbdulKarim Adisa (Rtd) was posted to the State as Military Governor. It was during his tenure, precisely Tuesday, 27th August, 1991, that another nationwide State creation exercise was performed during which Osun State with the appellation "State of Living Spring" was carved out of Oyo State.

Late Chief Kolapo Olawuyi Ishola was sworn-in as the third Executive Governor of the State on January 2, 1992 at the inception of democratic rule in the Third Republic. He was there until November 17, 1993 when General Sanni Abacha came on board as the Military Head of State of the Federal Republic of Nigeria.

At the return of the military in the governance of the country, Navy Captain, later Rear Admiral Adetoye Sode (rtd) was posted to Oyo State as Military Administrator on 9th December, 1993. Late Colonel Chinyere Ike Nwosu (Rtd) was the Military Administrator of the State between 1994 and 1996, while Col,

Ahmed Usman (rtd) became Military Administrator of the State between August 1996 and 1998.

The last Military Administrator before the advent of civil rule of May 29, 1999, was Compol (later AIG) Amen Edore Oyakhire (rtd). He handed over to late Alhaji (Dr) Lamidi Onaolapo Adesina (popularly known as LAM) as the fourth Executive Governor of the State. Senator Rashidi Adewolu Ladoja became the fifth Executive Governor of Oyo State on 29th May, 2003.

Otunba (Dr) Chirstopher Adebayo Alao-Akala was sworn-in on Thursday, 12th January, 2006 as the Executive Governor of Oyo State in order not to create a vacuum in government administration and to salvage the then existing political situation in the State culminating in the impeachment of Governor Rashidi Ladoja by the members of the House of Assembly. In December, 2006 Alhaji Rashidi Ladoja was reinstated by the Supreme Court of Nigeria judgement to continue as the Governor of Oyo State. In May 29th, 2007 Otunba (Dr) Chirstopher Adebayo Alao-Akala was sworn-in as the Governor of Ovo State. In May 29th, 2011 Senator Abiola Ajimobi came in as the incumbent Governor of Oyo State and he was there for the second term which made him to be the first Governor to be elected twice consecutively in the State. His governance lasted till May 29th, 2019. In May 29th, 2019 Engineer Abiodun Olusevi Makinde popularly known as Omituntun came into power and will drive the Pacesetter State till May 29th, 2023.

GEOGRAPHY

The topography of the State is one of the gently rolling lowland in the South, rising to a plateau 40 metres and above in the North. The State is well drained with rivers flowing from the upland in the North/South direction. The major rivers are Ofiki, Ogun, Shasha, Oba and Opeki. The vegetation pattern of the State is that of rain forest in the South and guinea savannah to the North. Thick forest in the south gives way to grassland interspersed with trees in the North.

POLITICAL ZONES

The State is divided into three Senatorial Districts of Oyo North, Oyo Central and Oyo South, Oyo North has 13 Local Government, viz Saki West, Saki East, Atisbo, Irepo, Olorunsogo, Kajola, Iwajowa, Ogbomoso North, Ogbomoso South, Iseyin, Oorelope, Oriire and Itesiwaju.

Oyo Central comprises 11 Local Governments: Afijio, AKinyele, Egbeda, Ogo Oluwa, Surulere, Lagelu, Oluyole, Ona-Ara, Oyo East, Oyo West and Atiba. Oyo South consists of 9 Local Governments. They are: Ibadan North, Ibadan North East, Ibadan North West, Ibadan South East, Ibadan South West, Ibarapa Central, Ibarapa East, Ibarapa North and Ido.

The State has three elected Senators, 14 members in the House of Representatives and 32 members in the State House of Assembly.

	Oyo Central (11)	Oyo North (13)	Oyo South (9)
i	Afijio	Saki West	Ibadan North
ii.	Akinyele	Saki East	Ibadan North East
iii	Egbeda	Atisbo	Ibadan North West
iv	Ogo-Oluwa	Irepo	Ibadan South East
٧.	Surulere	Olorunsogo	Ibadan South West
vi.	Lagelu	Kajola	Ibarapa Central
vii	Oluyole	Iwajowa	Ibarapa North
viii	Ona Ara	Ogbomoso North	Ibarapa East

ix.	Oyo East	Ogbomoso South	Ido
х	Oyo West	Iseyin	
xi	Atiba	Oorelope	
		Oriire	
		Itesiwaju	

• SETTLEMENT PATTERN

People in Oyo State live in various types of human settlements, varying from farmstead, hamlets, villages, towns, cities and metropolis.

The hierarchy of human settlements is usually devided by the settlement size, size of population, availability and scales of infrastructure, social amenities, services and the functions of the settlements. These settlements are used in identifying the hierarchy of the settlement within Oyo State.

SIZE OF SETTLEMENT

Oyo State ranks amongst the most urbanized States in Nigeria. It has many large urban settlements. Ibadan metropolis, the State capital, is the largest city in African, South of the Sahara. It has development into a metrololis, growing fast towards becoming a megalopoli. Other large urban settlements in Oyo State are Ogbomoso, Oyo Iseyin, Saki and Okeho. Some of the urban settlements of medium size are: Igbo-Ora, Igbeti, Igboho, Kisi, Iganna and Eruwa. Oyo State is also blessed with small-sized urban settlements such as: Lanlate, Ago-Are, Fiditi, Tede, Idere, Out, Awe, Ayete, Ilora, Tapa, Moniya, etc. At the lowest level of the hierarchical order are the small villages, hamlets and farmsteads. They are usually of small sizes. These villages, hamlets and farmsteads are more concentrated in the southern part of the State.

• THE PEOPLE

The people of Oyo State are Yoruba with a common ancestor in Oduduwa. Within the State however, there are sub-ethnic groups with distinct dialect peculiarities. The people of Oyo State may be divided into five broad groups, viz Ibadans, Ibarapas, Oyos, Oke-Oguns and Ogbomosos.

• IBADANS

The Ibadans have their settlements in the city of Ibadan and surrounding farms and villages. They trace their roots Lagely to a warrior. The city grew around a legenday baobab tree from which it derived its name; it grew guickly, attracting warriors and refugees from the internecine wars that raged Yorubaland in the 28th century. Over the years, the diverse background of the early settlers has evolved into a sub-cultural mix that is unique in Yorubalnd. The system of promotion from Compound Head (Mogaji) to the throne is exclusive to the Ibadans. The people are spared the unhealthy rivalry and in-fighting that attends filling of vacant stools. The people were originally warriors and farmers but are now gainfully employed in all areas of human endeavor.

• OYOS

The Oyos occupy a geographic location to the north of Ibadan incluing Oyo town, surrounding towns and villages in ancient times, Oyo Empire rules over a sizeable chunk of Yorubaland and beyond. The Oyos were core people of the Oyo Empire. Today, the Empire is

no more, but the people retain their proud heritage. They are engaged in all forms of modern business activities and human endeavours. Oyo State is named after the rich heritage of the people.

OGBOMOSO

The Ogbomoso dwell in the town of that nemean and surrounding towns and villages. The people have their home on the strategic route linking the northern parts of Nigeria to the south. In times past, there were fearless warriors. They have many things in common with the Oyos in particular and other sub-cultural groups in Yorubaland. Today, the people are established in all areas of modern business and public service. They are renowned traders, and can be located in any part of the country conducting their businesses. They are established all over Northern Nigeria and the West African sub-region.

• IBARAPAS

The Ibarapas are scattered over seven major towns and surrounding villages. The towns are: Eruwa, Tapa, Ayete, Igbo-Ora, Lanlate, Igangan and Idere. The Ibarapas have a distinct dialect that separates them from their nearest neighbours. The people have similarities with Oyos, they are mainly farmers. Yam and cassava flour (elubo) are major farm products in the area. They also engage in plantation farming-cultivating cocoa and palm produce.

OKE-OGUNS

The Oke-Oguns occupy the guinea savannah area of Oyo State. Many sources ascribe same origin to the Oke-ogun people and the Oyos. The people are scattered over several towns and villages, namely Iseyin, Saki, Okeho, Igbeti, Igboho and others. The people are hardworking and hospitable. The people of Oke-ogun are mainly farmers. The area is tagged the "Food baskets" of Oyo State. Weaving and pottery are cottage industries well development among the people. The people are noted for their business acumen.



Oyo State is located between latitude 7 3 and 9 12 North of the equator and longitudes 2 47 and 4 23' East of the Meridian. This location confers on the State the equatorial climatic conditions. The State covers a total of 27,249square kilometers of land mass on altitude 500m south and 1,219m north. It is bounded in the South by Ogun State (Gateway State), in the North by Kwara State (State of Harmony). In the west; it is bounded partly by Ogun State and by the Republic of Benin, while in the East; it is bounded by State of Osun (State of the living spring) in the East.

Few Notable Oyo State Indigenes

- Engr. Oluseyi Abiodun Makinde, Oyo State Governor
- Oba Lamidi Adeyemi III, Alaafin of Oyo
- Oba Saliu Oyetunji Ajeoguguniso1 (Olubadan of Ibadan Land)

- Senator <u>Rashidi Adewolu Ladoja</u>, Former Governor of Oyo State (2003–2007)
- Otunba (Dr) <u>Christopher Adebayo Alao Akala</u>, Former Governor of Oyo State (2007-2011)
- Senator Isiaq Abiola Ajimobi Governor of Oyo State(2011-2019)
- Chief Lekan Alabi
- Senator Kola Balogun
- Late Chief Richard Akinjide (Former Attorney General of the Federation)Politician
- Senator (Rt. Hon.) <u>Monsurat Sunmonu</u>, First female Speaker OYHA and first female Senator from Oyo state
- Oloye Jumoke Akinjide, Politician
- Chief Bode Amao, Businessman
- Chief Micheal Koleoso
- Chief Harry Akande, Businessman
- Chief Kola Daisi, Businessman
- Mr. Niyi Otunla, Former Accountant General of the Federation
- Prof James Adelabu, Former Vice Chancellor, University of Abuja, Nigeria
- Chief Mustafa Adebayo Oyero, Seasoned Public Administrator
- Prof. Dibu Ojerinde, Former JAMB Registrar
- Ambassador Olusola Saanu

CLIMATE AND VEGETATION

There are two distinct seasons namely wet and dry seasons. The wet season is the period for rainfall which is between April and October characterized by double maxima distribution in the Southern part, a result of the influence of the South Westerly monsoon wind on the atmosphere. The dry season covers between November to March and is characterized by hot weather. Between December and early January, the hot weather is dry and accompanied by dust storms due to the effect of North-East trade winds. The rainfall pattern is remarkably constant ranging between 1, 211mm at Kishi in the far North and 1,264mm at Ibadan in the South over the past two decades. The average annual rainfall is estimated at between 1,194mm in the North and 1,278mm in the South. Mean temperature is 27°C while sunshine hours per day in the State capital ranges from 2.4 hours in August to 7 hours in February.

Base on the prevailing climatic and soil characteristics, three vegetational zones are identifiable in the state. These are Forest, Savannah and the derived Savannah. The Forest zone with high relative humidity favours the cultivation of tree crops such as Cocoa, Kola, Citrus and Oil Palm as well as arable crops like Maize, Cassava, Yam and Rice. Areas within Ibadan zone and up to Fiditi fall within the forest zone.

The derived savannah zone has a mixture of Forest and Savannah vegetations, Oyo, Ogbomoso, Ilora, Fashola, Eruwa and Lanlate fall within this zone.

The Savannah zone favours mainly arable crops such as Sorghum, Maize, Cowpea and Yam with some pockets of land which can support tree crops. The wide expanse of land covered by Oyo zone in the South to saki zone is savannah.

Months	Minimum Temperature (°C)	Maximum Temperature (°C)
January	21.30	34.00
February	24.70	35.40
March	24.10	34.70
April	24.60	34.00
May	23.50	32.00
June	22.70	29.70
July	22.30	28.10
August	21.30	27.70
September	22.40	29.80
October	22.70	30.90
November	23.30	31.50
December	24.00	33.20

DISTANCE OF LOCAL GOVERNMENTS TO STATE SECRETARIAT, IBADAN

S/N	Local Government	Headquarters	Distance
1	Saki West	Saki	167.290km
2	Atisbo	Tede	152.38km
3.	Oorelope	Igboho	204.570km
4.	Saki East	Agoamodu	175.630km
5.	Itesiwaju	Ottu	119.068km
6.	Kajola	Okeho	107.340km
7.	Iwajowa	Iwere Ile	137.580km
8.	Iseyin	Iseyin	81.670km
9.	Irepo	Kishi	234.09km

	-		
10.	Olorunsogo	Igbeti	179.580km
11.	Ogbomoso North	Kinnira	105.660km
12.	Ogbomoso South	Arowomole	101.210km
13.	Atiba	Offa Meta	55.150km
14.	Oyo West	Ojongbodu	51.960km
15.	Oyo East	Kosobo	52.840km
16.	Afijio	Jobele	42.440km
17.	Orire	Ikoyi-Ile	115.370km
18.	Ogo Oluwa	Ajaawa	83.100km
19.	Surulere	Iresa Adu	121.850km
20.	Ibarapa East	Eruwa	69.318km
21.	Ibarapa Central	Igboora	90.970km
22.	Ibarapa North	Ayete	103.570km
23.	Akinyele	Moniya	15.070km
24.	Egbeda	Egbeda	18.620km
25.	Oluyole	Idi-Ayunre	23.560km
26.	Iddo	Iddo	23.510km
27.	Ona Ara	Akanran	25.070km
28.	Lagelu	Iyana Offa	25.930km
29.	Ibadan North	Agodi Gate	2.460km
39.	Ibadan North East	Iwo Road	4.990km
31.	Ibadan South East	Маро	5.760km
32.	Ibadan North West	Onireke	12.430km
33.	Ibadan South West	Aleshiloye	4.400km

POPULATION

According to the 2006 population Census, the population of Oyo State is as follows

Males > 2,809,840

Female> 2,781,749 Total> 5,591,589

ESTIMATED POPULATION OF OYO STATE BY SEX AND LOCAL

GOVERNMENT, 2020

Local	2020 Estimated Population			2020
Government	Male	Female	Total	Population Density
Afijio	105,375	104,290	209,665	287
Akinyele	167,489	168,477	335,966	641
Atiba	133,659	133,206	266,865	150
Atisbo	90,010	84,412	174,422	57
Egbeda	218,140	231,763	449,903	2,333
Ibadan North	242,061	246,665	488,726	17,732
Ibadan North East	259,883	265,840	525,723	29,082
Ibadan North West	119,612	124,702	244,315	9,315
Ibadan South East	206,731	215,913	422,643	24,815
Ibadan South West	221,463	227,576	449,039	11,019
Ibarapa East	82,629	81,130	163,760	369
Ibarapa North	94,083	91,786	185,869	220
Ibarapa Central	81,326	77,755	159,081	129
Ido	83,218	81,881	165,099	166
Irepo	99,295	93,011	192,306	192
Iseyin	205,040	200,413	405,453	297
Itesiwaju	104,401	97,661	202,063	132
Iwajowa	83,229	79,903	163,132	64
Kajola	160,500	157,569	318,069	516
Lagelu	117,725	117,238	234,963	686
Ogbomoso North	164,037	151,385	315,422	1,683
Ogbomoso South	80,675	78,542	159,217	2,298
Ogo Oluwa	52 <i>,</i> 983	50,432	103,414	277
Olorunsogo	66,294	62,723	129,017	119
Oluyole	162,377	160,345	322,722	508
Ona Ara	207,176	214,062	421,238	1,440

Oore Lope	84,060	80,907	164,967	177
Oriire	121,286	115,699	236,985	110
Oyo East	98,575	98,259	196,835	1,350
Oyo West	109,282	107,161	216,443	406
Saki East	88,847	83,976	172,823	200
Saki West	219,964	213,483	433,447	212
Surulere	113,682	108,918	222,600	140
Total	4,445,107	4,407,083	8,852,192	107,112

TERRAIN OF OYO STATE

Local Government	Plain Land	Highland	Wetland	Total Land Area
Afijio	349.8	379.9	1.1	730.8
Akinyele	77.45	446	0.85	524.298
Atiba	83.92	1676.7	22.36	1782.981
Atisbo	1159.4	1838.1	40.55	3038.045
Egbeda	192.81	0	0	192.805
Ibadan North	19.96	7.6	0	27.562
Ibadan North East	12.98	5.1	0	18.077
lbadan North West	12.23	14	0	26.228
Ibadan South East	17.03	0	0	17.032
Ibadan South West	40.75	0	0	40.751
Ibarapa East	441.03	0	2.99	444.016
Ibarapa North	549.07	286.7	10.86	846.631
Ibarapa Central	1073.68	155.7	0.42	1229.803
ldo	341	652.3	3.53	996.825
Irepo	250.41	750.8	1.99	1003.2
Iseyin	324.6	1033.2	6.62	1364.416
Itesiwaju	1272.03	240	22.16	1534.193
Iwajowa	1352.68	1180.3	24.2	2557.184
Kajola	150.27	465.4	0.54	616.212
Lagelu	88.79	251.2	2.35	342.341

Ogbomoso North	149.37	38	0	187.365
Ogbomoso South	41.49	27.8	0	69.293
Ogo Oluwa	223.67	150.2	0	373.868
Olorunsogo	1088.58	0	0	1088.578
Oluyole	635.05	0	0	635.045
Ona Ara	106.15	184	2.46	292.607
Oore Lope	256.59	657.2	1.7	933.486
Oriire	693.2	1449.7	7.5	2150.404
Oyo East	145.81	0	0	145.812
Oyo West	435.31	92.6	4.77	532.677
Saki East	500.65	363.6	0	864.248
Saki West	1409.49	620.9	12.76	2043.153
Suurulere	1526.33	0	69	1595.328
Total	15021.58	12967	238.71	28245.264

CULTURE AND TOURISM

List of Tourists Centres and their Local Government

S/N	NAME	LOCATION	LOCAL GOVERNMENT
1	National Museum	Aleshinloye	Ibadan South West
2	New Agodi Gardens	Parliament Road	Ibadan North
3	Captain Bower's Tower	Oke-Are	Ibadan South East
4	Cultural Center	Mokola	Ibadan North
5	Ado-Awaye Suspended Lake	Ado-Awaye	lseyin
6	Oke-Badan Hill	ldi- Ayunre	Oluyole
7	Agbele Hill	Igbeti	Olorunsogo
8	Mapo Hill	Маро	Ibadan South-East

9	Zoological Garden	University of Ibadan	Ibadan North
10	Old Oyo National Park	Sepeteri	Saki
11	International Institute of Tropical Agriculture (I.I.T.A)	ldi - Ose	Akinyele
12	Nigerian Television Authority (NTA)	Agodi Gate	Ibadan North
13	Ikere Gorge Dam	Ikere	Iseyin
14	Iya Nla Hill	Tede	Atisbo
15	Asabari	Saki	Saki
16	Alaafin's Palace	Оуо	Atiba
17	Igbo-Oba	Igboho	Oorelope
18	Irefin's Palace	Ibadan	Ibadan North
19	Soun's Palace	Ogbomoso	Ogbomoso North
20	Oke- Olorunkole	Akinyele village	Akinyele
21	Cocoa House	Dugbe	Ibadan North West
22	Angel's Foot Print	Ori-Oke Olorunkole	Akinyele
23	Eluku Rock Formation	Idi-Ayunre	Oluyole
24	Eleyele River	Ibadan	Ibadan North West
25	Leather Work	Оуо	Oyo West/Atiba
26	Calabash Carving Centre	Оуо	Atiba/Oyo West`
27	Agbaku Cave	Оуо	Oyo East
28	University Teaching Hospital	Ibadan	Ibadan North

	(U.C.H)		
29	University of	Ibadan	Ibadan North
	Ibadan		
30	Trans	Ibadan (Bodija)	Ibadan North
	Amusement Park		
31	Aso-Oke Weaving	lseyin, Oyo,	Iseyin, Oyo,
		Ogbomoso	Ogbomoso
32	Kurunmi Relics	ljaye	Akinyele
33	Aseyin Palace	Iseyin	Iseyin
34	Moshra Hill	Okeho	Kajola
35	Odo-Eye	Iganna	Iwajowa
36	Asejire Dam	Egbeda	Egbeda
37	Obafemi	Oke-Ado	Ibadan South West
	Awolowo		
	Stadium		
38	Messo Hill	ljio	Iwajowa
39	Obo Water Falls	Iganna	Kajola
40	Old City on the	ljio	Iwajowa
	hill		
41	Oke Wall City	Igbojaye	Itesiwaju

BRIEF ON SOME TOURIST ATTRACTION CENTRES IN OYO STATE

1. National Museum, Alesinloye

Here, culture and tradition of the area, Ibadan people of South Western part of Nigeria are displayed. The Museum shows the inter-related of different cultures and give the history of the people. It is a museum of Unity. The car last used by Late Chief Samuel Ladoke Akintola, the last premier of the Western Region is on exhibition in the Museum.

2. <u>Cultural Centre, Mokola Hill</u>

The culture and tradition of the Oyos are embodied in the centre.

3. <u>Ministry of Commerce and Cooperatives, Secretariat,</u> <u>Ibadan</u>.

The first building that housed all other Ministries during the Lordship of Late Obafemi Awolowo built in 1939.

4. Mapo Hall, Ibadan

A colonial legacy designed by Engr Taffy Jones in 1925. The First Local Government Council Office in Nigeria.

5. <u>University of Ibadan</u>

The 1st University in Nigeria now Rejuvenated.

6. <u>IITA Forest (International Institute of Tropical Agriculture) Idi-</u> <u>Ose, Ibadan</u>:

Thickest of climbers grow in openings where the secondary nature of the forest is most apparent with clumps of bamboo Bambusa vulgaris etc. The forest is a good place for birdwatching because it has numerous species of tropical birds. The forest reserve, which is a mature lowland rainforest with scattered emergent also has sporting facilities such a 9-hole golf course, football pitch, badminton court, lawn tennis court, table tennis and a swimming pool within the institute.

7. <u>Nigerian Television Authority (NTA), Ibadan</u>: Built in 1959 by late Obafemi Awolowo. This television station used to be known as WNTV before it was changed to NTA Ibadan. It is the oldest television station in the whole continent of Africa and it serves as a museum in journalism. It is an idea place to learn more about journalism in Nigeria.

8. UCH, Ibadan

1st Teaching Hospital in Nigeria

- 9. <u>Liberty Stadium, Ibadan</u> The 1st Sport complex in Nigeria.
- **10.** <u>Cocoa Research Institute of Nigeria(CRIN)</u> Research into cocoa and other tree crops.
- 11. <u>Horticultural Research Institute of Nigeria, Idi-Ishin, Ibadan</u>. Research into horticulture.
- 12. <u>Stored Products Research Institute of Nigeria, Onireke,</u> <u>Ibadan</u>. Research into stored products.
- **13.** Forestry Research Institute of Nigeria (FRIN), Gambari Research into Cocoa and seedlings.

14. Ikere Gorge Dam, Ikere-Iseyin

An exciting and relaxational dam with wonderful scenery. It has hydro-electricity generation potentials.

15. Manor House, Iseyin

A Colonial legacy. Arrest house of visiting Colonial Administrators of Oyo Province. Built on a hill with panoramic view of the city of Iseyin and adjoining villages.

16. Aseyin Palace

Still retains its carved wooden poles

17. Iya Nla Hill, Tede

A mighty rock which used to be abode of the inhabitants during the inheritance wars of the Yorubas.

18. Asabari Hill, Saki

Asabari Hill is a rocky out crop which was believed to have assisted the inhabitants during the olden days.

19. <u>Ladoke Akintola University of Technology (LAUTECH),</u> <u>Ogbomoso</u>

One of the best State University in Nigeria and named after the last Premier of Western Region Late Samuel Ladoke Akintola.

20. Alaafin's Palace, Oyo

Contains an ancient armoury, mysterious chains and Ajagbon tree under which the Soun prevail during cultural/tradition festival. A stone throw to the palace is an acient gulag.

21. Soun's Palace, Ogbomoso

Contains relics of Yoruba, a 344 years old tortoise (now dead) and Museum. It is an embodiment of Yoruba Culture and tradition at its best.

22. Sogidi Lake, Awe

A mysterious lake where it is believed that fishes caught in the lake will not cook for eating.

23. Kurunmi Battle Ground Ijaye

Ijaye is one of the oldest towns in Oyo state and Kurunmi the Are Ona Kakanfo 'Generalisimo' of Alaafins held forth the reigns until the town was **besieged by the Ogunmola**.



BOWER'S TOWER

Relics and monuments of historical facts that surfaced during the creation of Ibadan are the prestigious Bower's Tower in Oke Are, Agodi Garden, Trans Amusement Park, First Television in Africa now NTA Ibadan, Museums in Alesinloye, Cocoa House at Dugbe, Mapo Hall at Oja'ba, Premier Hotel and many others that once made Ibadan a tourist's delight.

Bower's Tower is located on the summit of Oke-Are, the highest hill in Ibadan, from which one enjoys a commanding view of the city. Oke-Are ("The Army Chief's Hill") is the site central to Igbo-Agala (Agala Forest) in Sapati Area.

The monument was erected in 1836 as a memorial to Captain Robert Lister Bower, the first British resident in Ibadan and the Travelling Commissioner for the interior of Yoruba land (as the stiffly officious British termed his office), Southwestern Nigeria between 1893 and 1897. According to S. Ademola Ajayi, Bower's Tower is 60 feet high and 11 feet square with two entrances and a spiral staircase designed by Taffy Jones, the provincial engineer who also designed Mapo Hall. Natives of Ibadan nicknamed the tower 'Layipo', after the ladder-like spiral stairway to the top of the tower.

From the top of the Tower, the ancient city lays before you, spread out in her splendor; but today, getting to the peak of the Tower will not make one see more than 1/3 of the great city of warriors.

Bowers Tower, according to some of the residents around that place was a source of economic fortune to the people of the area. The traffic into the heritage site blossomed and the economic activity of its environment was a strong economic foundation for the growing generation.

AGODI GARDENS, IBADAN

This is a lovely park right in the midst of Ibadan. Agodi Gardens spread over 13 acres of land. The delightful spot shares the same locality with the premier hotel, Cultural Centre, University College Teaching Hospital, State Government Secretariat, and Bodija Housing Estate.

It was a place to be in Ibadan in the 70s and 80s to catch fun and enjoy a family outing. Second only to the popular University of Ibadan Zoological Garden, Agodi Gardens, Ibadan is a city recreational centre that any family or fun-seeking tourist would want to patronize. Tucked in the heart of the Oyo State capital, the garden is located at the foot of Mokola Hill, backing the State Government Secretariat, Agodi and the western part of the expansive Agodi Government Reserved Area (GRA) which houses both the seat of the State Government, Governor's Lodge and a prestigious Housing Estate.

While all these border Agodi Gardens on the eastern part, the recreational centre borders a lake, hilltop Premier Hotel and Cultural Centre on the west. The first teaching hospital in Nigeria, the University College Hospital (UCH) borders the centre on the southern part to give it an elitist and sophisticated environment.

Sprawling on a 35-hectre landed facility, the garden which was established as a biological and relaxation centre to provide recreational as well as educational services for inhabitants and visitors in 1967, as a foremost tourist centre.

ADO-AWAYE SUSPENDED LAKE Ado-Awaye Suspended Lake: The Heartbeat of Oke-Ogun



High in the sky soars the tranquil lyake Lake, also known as Ado-Awaye Lake, reposed graciously at the peak of Oke-Ado Mountain in Oyo State, South-West Nigeria. These mountains spread from Ado-Awaye town into the surrounding plains, standing imposingly above the verdant rainforests and they hold numerous natural, cultural and historical attractions which are of great spiritual significance to the Ado-Awaye people.

Ado-Awaye town itself is a small town with its own unique but interesting history. In ancient time, Ado and Awaye settlements existed separately. The ancestors of the Adó people were forced to migrate from Awori Land to settle at the top of Oke-Ado Mountain because of the Dahomey war. The ancestors of the Ado people found favour in the eyes of the gods of the mountain and were kept safe till the war subsided. When the Ado people later descended the mountain to settle at its foothill, the nearby Àwáyè people also decided to settle with them, and hence the name Adó-Àwáyè by which the town is called till this day.

While the Ado people lived on the mountain, they worshiped the mountain and revered the various unique natural formations they found on the mountain. It was said that barren women among the people at the time were able to give birth due to their devotion to the worship of the mountain. The tranquil lyake Lake is one of the most revered attractions on the mountain. The ancestors of the Ado people believe that the lake is so powerful that whatever prayer is made with its water will yield supernatural results. It is also said that there are sixteen (16) gods on the Oke-Ado Mountain. These gods are embodied in specific natural landmarks on the mountain. Each of these landmarks constitutes tourist attraction on the mountain, lined up along the path which leads up the mountain. The first of all the landmarks is the Ìshàgé Rock, which is a large elongate boulder of rock, balanced and standing upright on one of its small edges. The fact that this boulder has not fallen off the steep mountain side on which it rests remains a mystery to the Ado-Awaye people and tourists visiting the mountain. Ishage Rock is regarded as one of the most powerful among the gods on the mountain. It is said that it grants the wishes of people who prays at its foot. It was also said that whenever there is severe drought in the land, the chief priest of the mountain will visit the mountain and wrap a white cloth around the 'waist' of Ishage rock; rain will fall heavily upon the land that night and the Ishage Rock will drop off the white cloth.



Igboho was the second settlement of Alaafin of Oyo Empire after its first destruction by the Fulani jihadist and was then known as Oyo Igboho. It is situated on a plain but with hill locks all around. It was then the temporary Headquarters of Oyo Empire. It was a city famous for its magnificent city walls created and built for defensive purpose.

However, Alaafin Ofinran who led the people to Igboho did on route Igboho whie his successor Alaafin Egungunoju or Egunoju finally led the people to Igboho in 1510. Four Alaafins were buried at a place called Royal Forest (Igbo-Oba) in Igboho. It is sacred place where hunting, cutting and any other things are forbidden.

The four Alaafins (Royal Fathers) buried in the Royal Forest (Igbo-Oba) are Alaafin, Egungun Oju or Egunoju, Orompoto and Ajiboye Obamoro (Ghost Catcher that led the people back to Old Oyo (Oyo-ile) before final destruction in 1837.

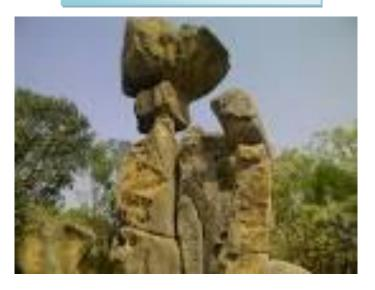
OLD OYO NATIONAL PARK



Upper Ogun Game and Old Oyo were separated reserves until 1963 when they were merged and re-named Upper Ogun Game Reserve. It is one of the national parks of Nigeria, located across Northern Ovo State and Southern Kwara State, Nigeria. The park has total land mass of 2,512 km² and is located in South West park of Nigeria, specifically Northern Oyo State at latitude 8° 15' and 9° 00'N and longitude 3° 35' and 4° 42' E. The location has inevitably placed the park at a vantage position of abundance land area as well as diverse wildlife and cultural/historical settings. Eleven Local Government Areas out of which ten (10) fall within Oyo State and one (1) in Kwara State surround it. The Administrative Head Office is located in Oyo, Isokun area along Oyo-Iseyin Road, where necessary information and booking could be made. The landscaping and organized space within the large yard has made the facility very endearing to the public. It is rich in plant and animal resources including buffaloes, bushbuck and a variety of birds. The park is easily accessible from South-Western and North-Western Nigeria. The nearest cities and towns adjoining Old Oyo National Park include Saki, Iseyin, Igboho, Sepeteri, Tede and Igbeti which have their own commercial and cultural attractions for tourists. The park takes its name from Oyo-Ile (Old Oyo), the ancient Political Capital of <u>Oyo Empire</u> of the <u>Yoruba people</u>, and contains the ruins of this city. Oyo Ile was destroyed in the late 18th century by <u>Ilorin</u> and <u>Hausa/Fulani</u> warriors at the culmination of the rebellion of <u>Afonja</u>, <u>commander</u> of Oyo Empire's provincial army for which he allied himself with Hausa/Fulani <u>Muslim jihadists</u>.

The national park originated in two earlier native administrative forest reserves, Upper Ogun established in 1936 and Oyo-Ile established in 1941. These were converted to game reserves in 1952, then combined and upgraded to the present status of a National Park.

AGBELE ROCK FORMATION




his occurrence took place at Oke-Ogun Igbeti, Olorunshogo Local Government Area of Oyo State.

Historically, there is this believe in the ancient time that nemesis follows every actions of a human being, which in the case of this woman who metamophorsed from a natural structure to a hill, one in human form. Everyone in Oke-Ogun, Igbeti, Olorunshogo Local Government Areas of Northern part of Oyo State believes the history of this rock called "Agbele" depicts a 19th century powerful and popular woman in the town. With a baby on her back, she went to a rocky side of the town to steal pieces of sliced yam being dried by sunlight. In those days, there is instant nemesis for every wrong action taken. Therefore this woman metamorphosed into a rock (just like Lots wife turning into salt in the Holy Bible).

A critical look at the human-like structure; the stones above signify the calabash she put the piece of yam stolen on her head, then the back represent the baby she was backing, the stone in between represent the head while beneath being the body.


THE WONDERFUL GIANT TORTOISE, OGBOMOSO



CULTURAL ACTIVITIES ASSOCIATED WITH OYO PEOPLE

A giant male land tortoise believed to have lived in the palace of the king of Ogbomoso for 344 years (died on Oct. 2019). The primeval town of Ogbomoso, the second largest city in Oyo State, has an ancient resident – a giant male land tortoise, which was acclaimed to have lived in the palace of the Soun (the king) of Ogbomosoland for 344 years until its death on 2^{nd} October, 2019.

In line with its age, it is called Alagba, which means "the elderly one" in Yoruba. And, in Ogbomoso, where the legendary tortoise lumbers about in the palatial grounds of the king, it is almost a sacrilege to refer to Alagba as a mere tortoise. It can carry full grown adult on its back but this has been discourage by the orders of the incumbent Soun HM Oba Jimoh Oladunni Ajagungbade III.



Here is an ancient palace, said to be over 200 years old, it was built with mud and timber (wood), and yet still standing strong on the soils of Ibadan City, southwest Nigeria. This palace is located in the Tropical Rainforest Region of Nigeria, enduring over two centuries of countless rainfall and sunshine, and has not collapsed. This palace is definitely a unique cultural, scientific and historical object we must do all we can to preserve.

The Irefin palace belongs to one of the Royal families of Ibadan.The Irefin clans were warriors in the days of old who settled in the Ibadan area known then as a resting settlement for travelers. The palace was the abode of a powerful chief in Ibadan enclave, called "Ba'ale Irefin", who ruled from 1912 to1914. Preserved at the ancient palace are ancient diaries showing old records of events that took place at the Irefin Palace in the olden days. Irefin Palace contains about One hundred and Eighty-Five (185) rooms and the building is still standing up till today. Among the numerous rooms in the palace are the **clan's 'spiritual powerhouse'** and **the judgment room** where misunderstandings within the clan are resolved or punishment meted out to the iniquitous. It is worthy of note to mention here that a part of the palace was used in the popular old Nollywood movie **Saworoide**.

CULTURAL ACTIVITIES ASSOCIATED WITH OYO PEOPLE

Culturally, the Oyos are noted with the best hospitality in the universe. Apart from the cuisines, the means of entertainment including the talking drum, sekere and other musical instruments.

A peep into entertainment industry of the Oyos include the Dundun, Gelede, Sekere Egungun etc which are used culturally during traditional festivals and at times staged to welcome visitors.

DUNDUN TALKING DRUMS



Dundun drums are said to have originated from among the ibaruba ethnic group in a town called Saworo (just 18km from Saki) when the group was under the rule of old Oyo Empire.

There are five drums in the set, namely: Gudugudu, Iya-Ilu, Omole isaju, Omole Ikeyin and Kerikeri or Agbada.

About five to six persons play the set at once with one or two persons in the reserve. There are other drums of dundun family such as Gangan or Adamo, Apala, Dadakuada or Pankeke.

GELEDE MASKS



Most Yoruba myths of origin can be found in the divination narratives knows at **Odu Ifa**. There are approximately 256 Odu Ifa, each of which contains a number of poems called **Ese Ifa**. A typical Ese Ifa is a narrative about a person or animal with a problem and the steps to resolve that problem. An Ese Ifa explains, the origins of Gelede as beginning with Yemoja, "The Mother of all the orisa and all living things." Yemoja could not have children and consulted an Ifa oracle, who advised her to offer sacrifices and to dance with wooden images on her head and metal anklets on her feet. After performing this ritual, she became pregnant. Her first child was a boy, nicknamed "Efe" (the humorist); the Efe mask emphasizes song and jests because of the personality of its name sake. Yemoja's second child was a girl, nicknamed "Gelede" because she was obese like her mother. Also like her mother, Gelede loved dancing.

After getting married neither Gelede or Efe's partner could have children. The Ifa oracle suggested they try the same ritual that had worked for their mother. No sooner than Efe and Gelede performed these rituals- dancing with wooden images on their heads and metal anklets on their feet- they started having children. These rituals developed into the Gelede masked dance and were perpetuated by the descendants of Efe and Gelede.

This narrative is one of many stories that explains the origin of Gelede. An outdated theory states that the beginning of Gelede might be associated with the change from a <u>matriarchal</u> to a <u>patriarchal</u> society.

EGUNGUN MASQURADES



Egungun, in the broadest sense of the word, refers to all types of <u>Yoruba</u> masquerades or masked, costumed figures. When used in its more specific, common sense, "Egungun" refers to the <u>Yoruba</u> masquerades connected with <u>ancestor reverence</u>, or to the ancestors themselves as a collective force. The singular form, for an individual ancestor, is **Egun**.

The classification of Egun or Egungun types, which might appear to be a fairly straightforward task, is in fact an extremely complex problem involving the comprehension of indigenous taxonomies. The difficulties include: the problem of distinguishing between personal Egun names and generic terms for types; the problem of determining "sets" where one masquerader may be regarded as within several type categories simultaneously; the practice of "layering," in which a masquerader wears one costume type over another and changes these during performance; and the variety of criteria used to classify Egungun as well as the range of variations within type categories. Such factors demonstrate the complexity attending the analysis of indigenous taxonomies and the classification of masquerade types. These same difficulties arise in the definition and use of the term Egungun itself.

Amongst the <u>Yoruba</u>, the annual ceremonies in honor of the dead serve as a means of assuring their ancestors a place among the living. They believe the ancestors have the responsibility to compel the living to uphold the ethical standards of the past generations of their clan, town or family. The Egungun are celebrated in festivals, known as **Odun Egungun**, and in family ritual through the masquerade custom.

In family situations, a family elder known either formally or informally as "Alagba" presides over ancestral rites. He may or may not be initiated into the local Egungun society. In matters that deal with whole communities, Egungun priests and initiates who are trained in ancestral communication, ancestral elevation and funerary rites are assigned to invoke and bring out the ancestors. They wear elaborate costumes in masquerade. Through drumming and dance, the Egungun robed performers are believed to become possessed by the spirits of the ancestors, as manifested as a single entity. The Egungun spiritually clean the community through the dramatic acting and miming of the robed priests. They demonstrate both ethical and a moral behavior that have occurred since their last visit. In this way, they expose the strengths and weaknesses of the community to encourage behavior more befitting of their descendants. When this performance is completed, the performers as Egungun give messages, warnings and blessings to the assembled spectators.

Important Egungun include the Oloolu and Alapansanpa, both of Ibadanland. Elewe of the <u>lgbómina</u> Yoruba <u>clan</u>, which is

common in the towns of <u>Òkè-Ìlá Òràngún</u>, Ìlá Òràngún, and Arandun, is also of particular prominence.

In <u>Brazil</u>, the main cult of the Egungun is found on the island of <u>Itaparica</u>, in the State of <u>Bahia</u>. Houses of worship dedicated to the Egungun also exist in other states.






Blacksmithing is a profession and is the art of forging items out of metals, minerals, and other trade goods. **Blacksmiths** utilize bars of metal unearthed and smelted by the mining profession along with various trade and magical goods to produce their wares.

Blacksmiths work by heating pieces of wrought iron or steel until the metal becomes soft enough for shaping with hand tools, such as a hammer, <u>anvil</u> and <u>chisel</u>. Heating generally takes place in a <u>forge</u> fueled by propane, natural gas, coal, charcoal, <u>coke</u> or oil.

Some modern blacksmiths may also employ an <u>oxyacetylene</u> or similar <u>blowtorch</u> for more localized heating. <u>Induction heating</u> methods are gaining popularity among modern blacksmiths. Color is important for indicating the temperature and workability of the metal. As iron heats to higher temperatures, it first <u>glows</u> red, then orange, yellow, and finally white. The ideal heat for most forging is the bright yellow-orange color that indicates *forging heat*. Because they must be able to see the glowing color of the metal, some blacksmiths work in dim, low-light conditions, but most work in well-light conditions. The key is to have consistent lighting, but not too bright. Direct sunlight obscures the colors.

The techniques of <u>smithing</u> can be roughly divided into forging (sometimes called "sculpting"), welding, heat-treating, and finishing.



Tie-dye is a modern term invented in the mid-1960s in the United States for a set of ancient <u>resist-dyeing</u> techniques, and for the products of these processes. The process of tie-dye typically consists of folding, twisting, pleating, or crumpling fabric or a garment and binding with string or rubber bands, followed by application of dye(s). The manipulations of the fabric prior to

application of dye are called resists, as they partially or completely prevent the applied dye from coloring the fabric. More sophisticated tie-dyes involve additional steps, including an initial application of dye prior to the resist, multiple sequential dye and resist steps, and the use of other types of resists (stitching, stencils) and discharge unlike regular resist-dyeing techniques, tie-dye is characterized by the use of bright, saturated primary colors and bold patterns. These patterns, including the spiral, mandala, and peace sign, and the use of multiple bold colors, have become cliched since the peak popularity of tie-dye in the 1960s and 1970s. The vast majority of currently produced tie-dyes use these designs, and many are massproduced for wholesale distribution. However, a new interest in more 'sophisticated' tie-dye is emerging in the fashion industry, characterized by simple motifs, monochromatic color schemes, and a focus on fashionable garments and fabrics other than cotton. A few artists continue to pursue tie-dye as an art form rather than a commodity.

The present system of weaving in Oyo State is only a modern revival of the craf that was once widespread in the country. Our grand-parents have been fashioning garments from wool, fix dye since the medieval times

The wears specialize in the production of beautiful and distinctive cloths from yarns which are often hand-spun and handdyed. Hand looms are used in a number of places in Oyo State till today, particularly in Iseyin which is generally referred to as the "Manchester of Oyo State". Ogbomoso is also famous for the production of the poplar hand-woven cloth called "SANYAN". Cloth is woven from wild silk and from locally grown cotton. A mixture of cotton threads and raphia is also woven into cloth, but is not used for clothing. Cotton is ginned on a block using an iron roller to squeeze out the seeds it is fluffed on a bow string, spun with simple spindle, and rewound into skeins ready for dyeing.

WOOD CARVING





In Yorubaland wood carver are men. There are two most important tools which are the adze, with which sculptural forms are fashioned and the knife which is used in fininshing the surface and with the carving, incised paterns. Both sculpture and geometrical designs are considered as art (Ona), and those who "carve part" (gbenegbena) in making figurines are distinguish from those who simply "carve wood" (gbegigbegi) into mortars, pestle and utilitarian

CLOTH WEAVING AT ISEYIN AND OGBOMOSO

owls. The formers are also known as "those who make art" (onisona), along with the embroiderers and leather workers. Of all the visual arts, wood carving accounts for the greatest variety of decorated and sculptural forms. Carved tools are used during initiation ceremonies of deities.

If a diviner are rectangular, circular or semi-circular wooden trays whose raised borders are carved, usually in low relief. Carved wooden poles are found in the palaces of Alaafin of Oyo, Aseyin of Iseyin and other prominent Obas in Oyo State.

AGRICULTURAL PRODUCTS IN THE STATE

- Arable crops: Cowpea, Maize, Cassava, Plantain, Yam, Cocoyam, Soyabeans, Guinea corn, Groundnut, Melon.
- ✓ **Tree Crops:** Cocoa, Kolanut, Oil Palm, Coffee, Cashew.
- ✓ Fruits: Citrus, Guava, Pawpaw, Banana, Pineapple, Plantain, Avocado pear, Wallnut, Mango.
- ✓ Vegetables: Tomato, Pepper, Onion, Okro, Garden egg, Eggplant, Several green leafy vegetables such as bitter leaf, Spinach, Cochorus etc.
- Wild but economic fruit: African bread fruit,
 - → "Agbalumo" --<u>Chrysophyllum</u> albidum
 - → "lyere"
 - → "Oro"
- --<u>Irvingia</u> gabornensis

--Spondia mombin

- --<u>Snysepalum</u> dulcificum
- → "Shea Butter"

→ "Agbayun"

--Butyrospermum paradoxum

- → "Locust Beans" --<u>Parkia chappertoniana</u>
- <u>Livestock:</u> The climate and vegetation of Oyo State supports all classes of livestock namely poultry, cattle, sheep, goat, rabbits, pigs, turkey, snails, etc.
- ✓ <u>Fisheries:</u> The State is landlocked but supports various aquacultural activities.

Fish products being produced include: --Fingerlings

- → Table fish
- → Ornamental
 - fishes

AGRICULTURAL ZONES AND LOCAL GOVERNMENT AREAS IN OYO

Agricultural	Local Government	Headquarters	No. of
Zones	areas		Cells**
Ibadan/	i. Ibadan North*	Bodija	
Ibarapa Zone	ii. Ibadan N/East*	Agodi	
	iii. Ibadan N/West*	Onireke	
	iv. Ibadan S/East*	Маро	
	v. Ibadan S/West*	Oluyole	
	vi. Ibarapa East	Eruwa	8
	vii. Ibarapa Central	Igboora	6
	viii. Ibarapa North	Ayete	6
ix. Iddo		Iddo	8
	x. Lagelu	Iyana-Offa	6
	xi. Oluyole	ldi-Ayunre	8
	xii. Akinyele	Moniya	8
	xiii. Ona Ara	Akanran	8

	xiv. Egbeda	Egbeda	6
Oyo Zone	xv. Afijio	Jobele	8
	xvi. Atiba	Offa Meta	7
	xvii. Oyo East	Ojongbodu	7
	xviii. OyoWest	Оуо	8
	xix. Iseyin	Iseyin	7
Ogbomoso	xx. Ogbomoso North	Kinirah	6
Zone	xxi. Ogbomoso South	Arowomole	6
	xxii. Ogo Oluwa	Ajaawa	8
	xxiii. Orire	Ikoyi- Ile	8
	xxiv. Surulere	Iresadu	8
Saki Zone	ki Zone xxv. Atisbo		8
	xxvi. Irepo	Kishi	7
	xxvii. Itesiwaju	Ottu	8
	xxvii. Olorunsogo	Igbeti	8
	xxix. Iwajowa	lwere- lle	8
	xxx. Kajola	Okeho	8
	xxxi. Oorelope	Igboho	8
	xxxii. saki East	Ago – Amodu	8
	xxxiii. Saki West	Saki	8
			208

✓ *Metropolitan LG., no Extension Agent in post

✓ ** Cell:- Coverage area of an Extension Agent.

ENGINEERING SERVICES

45

Infrastructural facilities are provided and maintained in the following Farm Settlements:

Name of	Local Govt.	Main	Hectarage	Distance
Farm	of Location	Crops/		from Hqts
Settlement		Livestock		(Secretariat)
i. Akufo	Ido	Arable	820.33	26km
ii. Eruwa	Ibarapa	Tree Crops	3,067.00	77km
iii. Ijaiye	Akinyele	Tree Crops	5,728.00	50km
iv. Ilora	Afijo	Arable	3,203.00	65km
		Crops/		
		livestock		
v. Ipapo	Itesiwaju	Arable	2,460.00	107km
		Crops		
vi.	Surulere	Arable	662.40	163km
Iresaadu		Crops		
vii. Lalupon	Lagelu	Poultry	12.4	25km
		pigs		
viii.	Ogbomoso	Arable	2,428.00	106km
Ogbomoso		Crops		

FORESTRY ACTIVITIES

- ✓ Agodi Gardens Historic perspective, Recreational Facilities
- ✓ Agodi garden began as part of Ogunpa Dam Plantation which was established in 1936. The initial objective of the 80hectare forest reserve was to control the flow of the ogunpa

stream into a land basin which was later made into a dam to supply pipe-born water to Government residential quarters.

- ✓ The species diversity of the reserve was expanded by Forestry Department of the State Ministry of Agriculture and Natural Resources with the planning of several tree species such as Cassia, Arere, Oganwo, Pine, Afara, Sida, Eucalyptus, Anthocephalus, Teak etc. The trees were planted in arboreta, holding a lot of educational and aesthetic appeal.
- ✓ The activities of successive Governments in citing other projects like Premier Hotel, Cultural Centre and Oba Akinbiyi High Schools I and II reduced the size of the reserve to 42 hectares. This remaining part of the original reserve was christened Agodi Gardens in 1967, commissioned for public use as a recreation centre and a Zoological Section phased out. Left there now are the green park and amenity nurseries.

Reserves and Plantations

Establishment of private wood lot is not enticing to the public due to the long gestation period of the trees. Thus, Government is still the owner of most plantations in the State.

✓ The forest reserves are mainly for timber production. Some fuel wood and pole plantations are established mainly for fuel wood supply through thinning while those that could survive the thinning activities are then processed as poles. The fuel wood in those days were mainly supplied to the Nigerian Tobacco Company (NTC) while the poles were supplied to the then Posts and Telegraphs (P&T) now NIPOST and NITEL.

Fore	Forest Reserves							
S/N	Name	L/G	High Forest	Savan nah	Year of Establ ishme nt	Fuel wood and pole plantati on	Land Area	Year Esta blish men t
i.	Ijaiye	Akinyel e	13,856	14,634	1961	Ibadan	2,590	1912
ii.	Osho	Akinyel e	3,704	-	1932	Eleyele	525.77	1965
iii.	Gamb ari	Ibadan	11,432		1916	Oke- Aremo	59.57	1935
iv.	Lanlat e/ Oloke meji	Ibarapa East		7,511	1934	Ogunpa	19.545	1954
V	Oloke meji	lbarapa East		1,170		Eruwa	101.01	1952
vi.	lgang an	lbarapa North		39,627	1935	Odo- Ogun	51.08	1958
vii	Olasei nde	lseyin		686	1951	Old & New Plant	77.27	1957
viii	Ola Hills	Ogbom oso south		2,300	1950	Shaki Plantati on	56.98	1958
ix	Opara	lwajowa		248,64 0	1940	Ogbom oso	88.06	1957
						Ago-Are (1)	777.00	1946

47 Forest Reserves, Fuel Wood and Pole Plantations:



I he Veterinary Division handles all policy matters relating to animal and public health. It prevents the transmission of animal diseases to man by ensuring that wholesome meat is offered to the public through its Meat Inspection services at various abattoirs, slaughter slabs in all Local Government Areas in the State and promotes the development of livestock industry in the state through the hospitals.

The hospital complex located at Mokola has a standard diagnostic center and gives the clinics and sub-clinics adequate support. The hospital also handles the sales of vaccines at subsidized prices. There are controls posts located along state boundaries where animal movements are controlled. Other facilities in the animal movement include Grazing Reserves and Stock Routes created to reduce farmer/pastoralists clashes.

Government established the Hides and Skins, Leather and Shoe Project to protect and further develop leather and footwear industries in the State. Various types of footwears including orthopedic types are produced by the project.

Serial	Station	Local	Year	Aim
No.		Governmen	Establishe	
		t	d	
i.	Vet. Hospital complex, Mokola.	lbadan North	1954	(a) Prevention, treatment and eradication of diseases in domestic

Veterinary Hospitals and Clinics in the State:

ii.	Vet. Hospital,	Oyo East	1950	animals through vaccination, treatments and management programmes
	Oyo.	-		
iii.	Vet. Hospital Saki	Saki West	1945	
iv.	Vet. Hospital, Ogbomoso	Ogbomoso North	1960	(b) Information dissemination center for Livestock Farmers.
۷.	Vet. Hospital, Iseyin	Iseyin	1992	Farmers
vi.	Vet. Hospital, Okeho	Kajola	1968	
vii.	Vet. Hospital, Kishi	Irepo	1973	
viii.	Vet. Hospital, Eruwa	Ibarapa East	1968	
ix.	Vet. Hospital, Igboora	Ibarapa Central	1960/1962	
х.	Vet. Hospital Igbeti	Olorunsogo	1968	
xi.	Vet. Hospital, Otu.	Itesiwaju	1983	
xii.	Vet. Clinic Igboho.	Oorelope	1983	

TREE CROPS DEVELOPMENT:

The development and improvement of tree crops like oil palm, cocoa, cashew, kola and horticultural crops are encouraged through the establishment and maintenance of nurseries of high yielding, disease resistant, early maturing seedlings for distribution to farmers at highly subsidized prices.

Nurseries of Tree Crops and Horticultural Seedlings:

The State Government has invested in the establishment of tree crop nurseries located in:

Serial	Site	Local Govt	Type of	Capacity	Remarks
No.	Location	Area	Seedlings	Seedlings	
i.	Ogbere	Ona-Ara	Oil-palm,	100,000	
			Cocoa Cashew,		
			Horticultural		
			seedlings.		
ii.	Akufo	Iddo	Oil-palm,	30,000	
			Сосоа		
iii.	Оуо	Оуо	Oil-palm,	40,000	
	Extension		Cocoa, Oil-		
	Work		palm, Cocoa,		
	Station		Cashew and		
Along Awe			Horticulatural		
	Road		Seedlings		
iv.	Ogbomoso	Ogbomoso	Oil-palm and	20,000	
		South	cashew		
٧.	Moor-Plan-	Iddo	Oil-palm,	8,000	
	Iddo		сосоа		
vi.	Olorunda	Ona-Ara	Oil-palm,	10,000	
			horticultural		

			seedlings		
vii.	Ijaiye	Akinyele	Oil- palm,Cocoa,	40,000	
			Cashew		
viii.	Alakuko (Tede)	Atisbo	Cashew	10,000	
ix.	llero	Kajola	Cashew	10,000	
х.	Idiya	Akinyele	Сосоа	20,000	Proposed
xi.	Esuobi	Lagelu	Oil-palm, Cocoa	10,000	Proposed

List of Government Tree Crop Plantations in Oyo State:

S/No.	LGA Location	Type Of Tree Crop	Location	Area (Ha)	Year Established	Remarks
i.	Akinyele	Oil-Palm	Tola, (Ijaiye)	25	1995	Estab. by CDU.
ii.	Akinyele	Oil-Palm	ljaiye Fram Settlement	10	2000	Estab. by CDU.
iii.	Akinyele	Oil-palm	Olosun (Ijaiye)	10	2000	Estab. by CDU.
iv.	Akinyele	Oil-Palm	Atan (Ijaiye)	10	2000	Estab. by CDU.
ν.	Oyo West	Cashew	Fashola	15	2000	Estab. by CDU.
vi.	Afijio	Cashew	RCDC Awe	15	2000	Estab. by CDU.
vii.	Iseyin	Cashew	OSISES farm	10	2000	Estab. by CDU.
viii.	Akinyele	Сосоа	Ajeerun Ijaiye	20	2000	Estab. by CDU.

Location of the State Reticulated Dams:

S/No.	Station	Year Construction	Communities
		Dam	
i.	Ago-Are	1984	Ago-Are
ii.	Oje Owode	1985	Oje Owode
iii.	Irawo	1989	Irawo
iv.	Igbeti	1986	Igbeti
v.	llero	1984	llero
vi.	llua	1987	Ilua
vii.	Iganna	1985	Iganna
viii.	Ayete 50% reticulate	1991	Ayete/Tapa
ix.	Pade 80% reticulated	1983	Pade & Villages around
х.	Okeho	1987	Okeho, Ayetoro Okeete
xi.	Kishi	1985	Kishi
xii.	Igboho	1988	Igboho
xiii.	Sepeteri	1984	Sepeteri

LIST OF MORIBUND COMPANIES/INDUSTRIES

- Cashew-Nut Processing Industries Askar Paints Road, Oluyole, Ibadan.
- 2. Conpole Nigeria Limited Otun Agbaakin Village via Moniya, Ibadan.
- 3. Oyo State Paper Mill Oluyole Industrial Estate Ring Road, Ibadan.

- 4. Trans-wonderland Plc Old Airport, Bodija Ibadan.
- 5. Trans Nigeria Assurance Premium House Jericho, Ibadan.

53

6. Trans Motel – Jericho Ibadan.

וצטטווט גטמע וצטפנו

- 8. Fruit Juice Factory, Oko
- 9. Integrated Waste Recycling Project, Orita-Aperin.
- 10. Pace-Setter Transport Service.
- 11. Ilaju Garri Processing Factory
- 12. Xingda Plastic
- 13. Mahindra Tractor Assembly Plant Eleyele, Ibadan.
- 14. Rosebud Nigeria Limited –.15 Obafemi Awolowo way, Ibadan.
- 15. Scanink Nigeria Limited -- Plot 8 New Oluyole Industrial Estate, Ibadan.
- 16. Isoglass Industrial Limited Plot 17 Oluyole Industrial Estate, Ibadan.
- 17. Century Edible Oils Limited plot 4 6 Oluyole Estate, Ibadan.
- 18. Tarra Industry Limited NW7/407 Ekotedo, Ibadan.
- 19. Nigerian Gas Cylinder Limited km. 22 Iwo road Ejioku, Ibadan.
- 20. Stone Group Limited Plot 11 Metropolitan Lagos/Ibadan Road, Ibadan.
- 21. Onibonoje Press and Bookshop Limited Felele Layout Challenge, Ibadan.
- 22. Niger Hygiene Limited Plot 1, Oluyole Industrial Estate, Ibadan.

- 23. Arinola Dawodu & Sons Limited No. 4 Fadeyi Street Agbowo U.I. Ibadan.
- 24. Odu'a Printing Press Co. Limited Eleyele Road, Ibadan.
- 25. Quick born Nigeria Limited Km 1 Monatan Iwo Road, Ibadan.
- 26. Best Oil Limited Km. 8/9 Lagos Road, Ibadan.
- 27. Goldseal Ventures Limited No. 10 Adedeji Balogun Street, Felele Ibadan.
- 28. NIPOL Limited Abeokuta Road, Ibadan.
- 29. Diamond Foods Limited Ije/Lagos Road, Ibadan.
- 30. Olly Chemist Limited NW7/5117 Benjamin Layout Eleyele, Ibadan.
- 31. Ensign Batteries Limited Awolowo Avenue Bodija, Ibadan.
- 32. Femo (W.A.) Limited C/o Crown Trust Building Dugbe, Ibadan.
- 33. T.S.G Nigeria limited km. 9 Iwo Road, Ibadan.
- 34. Arupa Industrial Limited Oke-itunu, Okoro Street, Ibadan.
- 35. Unilever Rubber Co. Limited Idiroko, Old Lagos road, Challenge, Ibadan.
- 36. First Principles Limited km ½ New Ife Road, Ibadan.
- 37. Premier Agro Oils Limited Oluiban Industrial Estate, Ibadan.
- 38. Aroaic Batteries Limited Kufo Village, Sango area Ibadan.
- 39. Idowu Ventures Limited Industrial Estate, Ogbomosho.
- 40. Blue Straps Limited Owode Industrial Estate km. 10 Abeokuta Road, Ibadan.
- 41. Albena Technical Limited Plot 8 Magazine Road, Ibadan.
- 42. Assiaplast Limited Km, 12 Old Lagos Road, Ibadan.

- Industrial Printing and Packaging Limited Plot 123, Alaafin Avenue, Oluyole Industrial Estate, Ibadan.
- 44. TAT Engineering Workshop Limited Plot 6/7 Laniyan Layout Idi–ishin, Ibadan.

55

L3tate, 1900011.

- 46. Boauri International Limited SW9/838 Old Lagos Road, Challenge, Ibadan.
- 47. Framan Enterprises Plot 34 SOPDC Estate Bashorun, Ibadan.
- 48. Alfo Industries Limited 24 Thomas Street Agbowo U.I. Ibadan.
- 49. Middle Point Inustrial Limited Plot 32, Metropolitan Industrial Estate, Ibadan.
- 50. Car-Go Motorcycles Limited Oluibadan Estate New Ife Road, Ibadan.
- 51. J.A. Ladeji & Sons Limited Apake Industrial Area, Ogbomosho.
- 52. M/S Union Production Limited Oluyole Industrial Estate, Ibadan.
- 53. Teco Stork Nigeria Limited 24 Obafemi Awolowo way, Ibadan,
- 54. Vikeap Printing and Packaging Limited New Iwo Road, Wofun, Ibadan.
- 55. International Cards Limited Plot 2 \$ 3 Oluyole Industrial Estate, Ibadan.
- 56. Standard Packaging Nigeria Limited Old Ijebu–Ode/Lagos Road Alomaja, Ibadan.

- 57. Cedar Plastics Nigeria Limited 83 Km. Old lagos Road, Ibadan.
- 58. Espesco Nigeria Limited P.A. House Ring Road, Ibadan.
- 59. Brimac Industries Limited Boy's Approved School, Off Ibadan Road, Iwo.
- 60. Timo Oye and Co. Limited Beside Omowunmi Hotel, Ogbomosho.
- 61. Abi Print and Packaging Limited SW/537 Lagos bye-pass Molete, Ibadan.
- 62. Retrofit Engineering Services Limited 23 College Crescent Ibadan.
- 63. Exton Industrial Limited Magazine Road Jericho, Ibadan.
- 64. Olasimbo & Co. Nigeria Limited 44, Siyanbola Street, Ring Road, Ibadan.
- 65. Lister Flour Mills Limited Old Lagos road, Podo Village Ibadan.

HOTELS, GUEST HOUSES, RESTAURANTS AND EVENT CENTERS BY ZONE

IBADAN ZONE

S/N	NAME OF HOTELS	LOCATION
1	The Town House Hotel	Iyaganku GRA,
2	Asabari Hotel	Off-Anfaani Road,
3	City Links Hotel	Scout Camp
4	Premier Hotel	Mokola Hill
5	U.I. Hotel	University of Ibadan
6	Lattad Hotel	Idi-Ishin
7	Green Spring Hotel	Old Ife Road
8	Kakanfo Inn	Joyce-B Road

9	Labod Hotel	Elewura, Sango
10	Taolad Hotel	Iwo-road/Ojoo Expressway
11	Lafia Hotel	Apata
17	Ten Motel	Rodiia
	57	
14	La кіспіе нотеі	воагја
15	Wallan Hotel	Ring Road
16	K.S. Motel	Total Garden
17	D'Castle Inn	Total Garden
	GUEST HOUSES	
1	Bamisola Guest house	Jericho
2	T.Exclusive	Basorun
3	Top One Garden	Podo, Orita
4	Vantage Guest house	Basorun
5	UPDC	Iyaganku
6	Onireke Guest house	Onireke
7	Supreme Guest house	America Quarters, agodi
8	Option 24/7	Officers Mess GRA, Ikolaba
9	Silyvia Palace	Iyaganku GRA
10	Angel Lodge	Jericho
11	B. Ways	Off Ring Road, Adeoyo
12	Alma Guest house	Bodija
13	C/A Guest house	72,Obembe
14	Angle Lodge	ldi-Ishin
15	Comfort Guest Inn	Orita Challenge
16	P.O.A Guest house	Iwo Road/Ojoo Express way
17	Horizon Suites	Oluyole
18	Borem Inn	Joyce-B road
19	Ogun/Osun Guest house	Oni & Son, Ring Road
20	NUJ Guest house	Iyaganku

	RESTAURANTS	
1	Mama Ope	Mokola
2	Klassic	Iwo Road
3	Pancho Vino	Town Planning, RING road
4	Koko Dome	Cocoa House, Dugbe
5	Kitchenette	Yemetu Oja
	EVENT CENTERS	
1	Pentorise	Awolowo Avenue
2	Jogor Center	Liberty Road
3	Time Out Entertainment	Oluyole Estate
4	Lemervile	Ring Road
5	Ibadan Civic Centre	Agodi
6	International Conference	University of Ibadan
	Centre	
7	Cultural Central	Mokola

OYO ZONE

S/N	NAME	LOCATION
1	Labamba Hotel	Ibadan/Oyo road
2	Dacamca Hotel	Behind Premier Tobacco
3	Alliance West African Hotel	Alliance Road
4	Plaza De Haruna Hotel	Elekeera
5	Ookure Guest Inn	Aawe
6	Retokins Hotel	Aawe
7	Femkins Hotel	Aawe
8	Babu Benz Guest House	Aawe
9	Motel De Klob	Aawe
10	Adesakin International Hotel	Aawe
11	Unique Hotel	Kosobo
12	Presige Guest INN	Bara

13	Royal Hotel	Bara
14	Shiata Guest House	Iseyin/Oyo road
15	Target Point Relaxation	Idi-Iba, Ilora

59

	······,·····	
18	Anike Guest House	Oke Gese,llora
19	Pythagoras Hotel	Ilora Road

OGBOMOSO ZONE

S/N	NAME	LOCATION
1	Evergreen Hotel	Agboye
2	Royal Crown Hotel	llorin road
3	Star Parade Hotel	Sabo
4	Rechades Motel	Isale General
5	Olugbon Hotel	Ikoyi road
6	Hotel Terminus	Opp. Soun Palace
7	Siktiam Hotel	Okirun road

ISEYIN ZONE

S/N	NAME	LOCATION
1	Classic Hotel	Peller road
2	Hollyland Hotel	Opp. Our Lady's
		Hospital
3	Silver Palace Motel	Okeho road
4	Corner Motel	Ado-Awaye/Ibadan road
5	Trans Motel	lseyin
6	Royal Palace Hotel	Okeho road

SAKI ZONE

S/N NAME	LOCATION
----------	----------

1	Freedom Hotel	Koleoso Way, Ajegunle
2	Tumbo Hotel	Ajegunle
3	Brishood Hotel	Komi road
4	Tunwoyin Motel	Army Barrack road
5	Surulere Hotel	Komi Area
6	Star International Hotel	Aibinu street, Oke-oro
7	Kazino Hotel	Ijesha road
8	Decent Hotel	Ijeha road
9	Adsuake Central Hotel	Igbeti
10	Omoesho Hotel	Igbeti
11	Standard Hotel	Omowumi area, Kisi
12	Base Two Hotel	Abunja, kisi
13	Sharp Corner Guest House	Okeho
14	Glory Guest House	Corner Area Iseyin
15	Shaddin Love Hotel	Bana ode road , llero
16	Ibukun Olu Guest House	Igboho road, Igbeti
17	Omoade Guest House	Ilero
18	Doyin Hotel	Igbope road, Igboho
19	More Hotel	Igboho
20	Ayegbami Hotel	Igboho
-		

BANKS AND THEIR LOCATION IN OYO STATE

Crest Microfinance Bank

Address: 43, Obafemi Awolowo Way, Ibadan, Oyo State, Nigeria

Richgate Homes

Address: A1, Akinyemi Way, Ibadan, Oyo State, Nigeria

<u>Ardenil</u>

Address: 1, Azeez Aina Layout, Ibadan, Oyo, Nigeria

Diamond Bank

1. Address: Ring Road, Ibadan, Ovo State, Nigeria

61

- של אין אין אין איט איטמע, ושמעמון, טעט שנמנב, ואוצרוומ
- 4. Address: Ui, Secretariat Road, Ibadan, Oyo State, Nigeria

Standard Chartered Bank

Address: 102, Moshood Abiola Way, Ibadan, Oyo State, Nigeria Bank Of Agriculture

Address: 5/976, Total Garden Sect Road, Ibadan, Oyo State, Nigeria

GTI Capital

Address: Ijebu Bypass, Ibadan, Oyo State, Nigeria

Polaris Bank

- 1. Address: 17, Lebanon Street, Ibadan, Oyo State, Nigeria
- 2. Address: Ring Road, Ibadan, Oyo State, Nigeria
- 3. Address: Oba Adebimpe Road, Ibadan, Oyo State, Nigeria
- 4. Address: Ijebu Ode Road, Ibadan, Oyo State, Nigeria
- 5. Address: Iwo Road, Ibadan, Oyo State, Nigeria
- 6. Address: St. Andrew's College Cash Centre, Ibadan, Oyo State, Nigeria
- 7. Address: Agbowo, Ibadan, Oyo State, Nigeria
- 8. Address: Iwo Road, Ibadan, Oyo State, Nigeria

<u>First Bank</u>

- 1. Address: Sw9/960, Ibadan, Oyo State, Nigeria
- 2. Address: 23, Bodija Mkt., Iso Pako Rd, Ibadan, Oyo State, Nigeria
- 3. Address: Oyo State Secretariat, Ibadan, Oyo State, Nigeria
- 4. Address: Amunigun Street, Ibadan, Oyo State, Nigeria
- 5. Address: Bank Road, Ibadan, Oyo State, Nigeria

- 6. Address: (formerly Gbagi Market Branch), Shop D 30, Ibadan, Oyo State, Nigeria
- 7. Address: C/o Ibadan (main) Branch, Ibadan, Oyo State, Nigeria
- 8. Address: 48 Molete/challenge Road, Ibadan, Oyo State, Nigeria
- 9. Address: 3 Queen Elizabeth Road, Ibadan, Oyo State, Nigeria
- 10. Address: 203 Obafemi Awolowo Way, Ibadan, Oyo State, Nigeria
- 11. Address: 7, Town Planning Way, Ibadan, Oyo State, Nigeria
- 12. Address: Old Lagos Road, Ibadan, Oyo State, Nigeria
- 13. Address: Ibadan U.i, Ibadan, Oyo State, Nigeria
- 14. Address: 59, Iwo Road, Ibadan, Oyo State, Nigeria
- 15. Address: Sawia, Olorunsogo Akanran Road, Off Lagos-iwo Road, Expressway, Ibadan, Oyo State, Nigeria

United Bank For Africa

- 1. Address: 104, Sebiotimo House, Ibadan, Oyo State, Nigeria
- 2. Address: 1 Abimbola Estate Abeokuta Road, Ibadan, Oyo State, Nigeria
- 3. Address: 42a, U/i Secretariat Road, Ibadan, Oyo State, Nigeria
- 4. Address: 42, Lagos Bye Pass, Ibadan, Oyo State, Nigeria
- 5. Address: Plot 2, Adekunle Fajuyi Way, Ibadan, Oyo State, Nigeria
- 6. Address: 14, Obafemi Awolowo Way, Ibadan, Oyo State, Nigeria
- 7. Address: 81/83, Iwo Road, Ibadan, Oyo State, Nigeria
- 8. Address: 1, Iwo Road, Ibadan, Oyo State, Nigeria
- 9. Address: Sw8/1137, Obafemi Awolowo Road, Ibadan, Oyo State, Nigeria
- 10. Address: New Gbagi Market Complex, Ibadan, Oyo State, Nigeria
- 11. Address: Regional Office, Lebanon Street, Ibadan, Oyo State, Nigeria
- 12. Address: 5, Obafemi Awolowo Way, Ibadan, Oyo State, Nigeria
- 13. Address: College Of Medicine, Ibadan, Oyo State, Nigeria
- 14. **Address**: Iwo-road, Ibadan, Oyo State, Nigeria *Zenith Bank*
- 1. Address: 92, Amunigun Street, Ibadan, Oyo State, Nigeria
- 2. Address: 108, Lagos By-pass Challenge, Ibadan, Oyo State, Nigeria

- 3. Address: 1a, Obafemi Awolowo Way, Ibadan, Oyo State, Nigeria
- 4. Address: 9, Iwo Road, Ibadan, Oyo State, Nigeria
- 5. Address: No 45, Osuntokun Avenue, Ibadan, Oyo State, Nigeria
- 6. Address: No 7, 7-up Road Oluyole Industrial Estate, Ibadan, Oyo State, Nigeria

Keystone Bank

- 1. Address: Plot E1/e2 Abeokuta Road, Ibadan, Oyo State, Nigeria
- 2. Address: 9, Gbenro Ogunbiyi Close, Ibadan, Oyo State, Nigeria
- 3. Address: Plot 11 & 12 Abayomi Layout, Ibadan, Oyo State, Nigeria
- 4. Address: 20 Oyo Road, Ibadan, Oyo State, Nigeria
- 5. Address: 1-2 Alli Iwo, Ibadan, Oyo State, Nigeria

Sterling Bank

- 1. Address: 529, Old Abeokuta Road, Ibadan, Oyo State, Nigeria
- 2. Address: 97, Lagos Road, Ibadan, Oyo State, Nigeria
- 3. Address: 36, New Court Road, Ibadan, Oyo State, Nigeria
- 4. Address: Oyo State Govt. Secretariat Complex, Ibadan, Oyo State, Nigeria
- 5. Address: 49a, Iwo Road, Ibadan, Oyo State, Nigeria
- 6. Address: 1, Magazine Road, Ibadan, Oyo, Nigeria
- 7. Address: 25, New Court Road, Ibadan, Oyo, Nigeria
- 8. Address: 2, Ososami Road, Ibadan, Oyo, Nigeria

First Inland Bank

- 1. Address: 10 Moshood Abiola Way, Ibadan, Oyo State, Nigeria
- 2. Address: 57 Agbeni Market Road, Ibadan, Oyo State, Nigeria
- 3. Address: 30 Oyo Road, Ibadan, Oyo State, Nigeria
- 4. Address: 5 Obafemi Awolowo Road, Ibadan, Oyo State, Nigeria
- 5. Address: Lebanon Street, Ibadan, Oyo State, Nigeria

Enterprise Bank

- 1. Address: Plot 6 University Crescent Bodija, Ibadan, Oyo State, Nigeria
- 2. Address: Challenge Round About, Ibadan, Oyo State, Nigeria
- 3. Address: 50 Adekunle Fjuyi Road, Ibadan, Oyo State, Nigeria
- 4. Address: 4 Iwo Road, Ibadan, Oyo State, Nigeria
- 5. Address: 59 Adekunle Fajuyi Road, Ibadan, Oyo State, Nigeria
- 6. Address: 34 New Court Road, Ibadan, Oyo State, Nigeria
- 7. Address: 42 Oba Adebimpe Road, Ibadan, Oyo State, Nigeria
- 8. Address: University College Hospital, Ibadan, Oyo State, Nigeria
- 9. Address: 93, Abayomi Bus Stop, Ibadan, Oyo State, Nigeria
- 10. Address: Ring Road Beside Tantilizer, Ibadan, Oyo State, Nigeria
- 11. Address: Opposite N.n.p.c. Depot, Ibadan, Oyo State, Nigeria
- 12. Address: Bola Ige International Market, Ibadan, Oyo State, Nigeria

<u>Unity Bank</u>

- 1. Address: 9, Lebanon Road, Ibadan, Oyo State, Nigeria
- 2. Address: Jimoh Odutola Street Old Gbagi, Ibadan, Oyo State, Nigeria

<u>Heritage Bank</u>

Address: 7, Dugbe Road, Ibadan, Oyo State, Nigeria

<u>GTBank</u>

- 1. Address: 11b, Jimoh Odutola Road, Ibadan, Oyo State, Nigeria
- 2. Address: Plot 14 Jfk Osibodu Layout, Ijebu Road, Ibadan, Oyo State, Nigeria
- 3. Address: Sw 9/21a, Ibadan-Abeokuta Road, Apata, Ibadan, Oyo State, Nigeria
- 4. Address: Commercial Plot 6a, UI Secretariat Road, Ibadan, Oyo State, Nigeria

- 5. **Address**: 27, Oyo Rd, Ajibade B/stop, Mokola,, Ibadan, Oyo State, Nigeria
- 6. Address: 106 Ring Road, Challenge, Ibadan, Oyo State, Nigeria

Central Bank of Nigeria

Address: Oba Adebimpe Road, Ibadan, Oyo State, Nigeria

Mainstreet Bank

- 1. Address: Ring Road, Ibadan, Oyo State, Nigeria
- 2. Address: E9/857b, Iwo Road, P.m.b. 46, Agodi, Ibadan, Oyo State, Nigeria
- 3. Address: University Of Ibadan, Ibadan, Oyo State, Nigeria
- 4. Address: 3, Fajuyi Road, Ibadan, Oyo State, Nigeria
- 5. **Address**: Bola Ige International Market (new Gbagi, New Ife Road Ibadan), Ibadan, Oyo State, Nigeria

<u>Access Bank</u>

- 1. Address: Plot 32, Bodija/university Of Ibadan Road, Ibadan, Oyo State, Nigeria
- 2. Address: Plot 1, Old Dugbe Market Scheme, Ibadan, Oyo State, Nigeria
- 3. Address: 37, Iwo Road, Ibadan, Oyo, Nigeria

Fidelity Bank

- 1. Address: 11 Jimoh Odutola Street, Ibadan, Oyo State, Nigeria
- 2. Address: 14 Obafemi Awolowo Road, Ibadan, Oyo State, Nigeria
- 3. Address: Challege Roundabout Adjacent Texaco Fillings Stations Ring Road, Ibadan, Oyo State, Nigeria
- 4. Address: 34,iwo Road By Idiape Junction, Ibadan, Oyo State, Nigeria

<u>Wema Bank</u>

- 1. Address: New Ife Road, Ibadan, Oyo State, Nigeria
- 2. Address: Agodi Gate Ife Road, Ibadan, Oyo State, Nigeria

- 3. Address: Secretariat Roundabout, Ibadan, Oyo State, Nigeria
- 4. Address: Abeokuta Road, Ibadan, Oyo State, Nigeria
- 5. Address: Oba Akinbiyi Shopping Centre, Ibadan, Oyo State, Nigeria
- 6. Address: New Gbagi Market, Ibadan, Oyo State, Nigeria
- 7. Address: Mokola Roundabout, Ibadan, Oyo State, Nigeria
- 8. Address: New Ife Road, Ibadan, Oyo State, Nigeria
- 9. Address: Near South Campus, Ibadan, Oyo State, Nigeria
- 10. Address: Polytechnic Road, Ibadan, Oyo State, Nigeria
- 11. Address: Plot 5, Old Dugbe Layout, Ibadan, Oyo State, Nigeria
- 12. Address: Abeokuta Road, Ibadan, Oyo State, Nigeria

First City Monument Bank

- 1. Address: Along University Of Ibadan Secretariat Road, Ibadan, Oyo State, Nigeria
- 2. Address: Dugbe, Ibadan, Oyo State, Nigeria
- 3. Address: Ojoo/ibadan Express Road, Ibadan, Oyo State, Nigeria
- 4. Address: University College, Ibadan, Oyo State, Nigeria

Stanbic IBTC Bank

- 1. Address: 15, Jimoh Odutola Street Ogunpa, Ibadan, Oyo State, Nigeria
- 2. Address: Uch-secretariat Road, Ibadan, Oyo State, Nigeria
- 3. Address: 1b, Moshood Abiola Way, Ibadan, Oyo State, Nigeria
- 4. Address: Mile 6, Ibadan, Oyo State, Nigeria
- 5. Address: Shop 37-39 Nigerian Army Post Service Housing Scheme Phase 2 Eleyele Road, Ibadan, Oyo State, Nigeria
- 6. Address: 127 Orita Challenge, Ibadan, Oyo State, Nigeria
- 7. Address: No 18b, Oyo Road, Ibadan, Oyo State, Nigeria Federal Mortgage Bank of Nigeria

Address: 1, Adekunle Fajuyi Road, Ibadan, Oyo State, Nigeria

<u>Ecobank</u>

- 1. Address: Beside Inaolaji Shopping Complex, Ibadan, Oyo State, Nigeria
- 2. Address: Beside Inaolaji Shopping Complex, Ibadan, Oyo State, Nigeria
- 3. Address: 2, Odeku Close, Ibadan, Oyo State, Nigeria
- 4. Address: 122, Abayomi Bus Stop, Ibadan, Oyo State, Nigeria
- 5. Address: 43, Lebanon Branch, Ibadan, Oyo State, Nigeria
- 6. Address: 24, New Court Road, Ibadan, Oyo State, Nigeria
- 7. Address: Sw8/95a, Obafemi Awolowo Way, Ibadan, Oyo State, Nigeria.

S/N	Name	Address
1	First Bank Plc, Awe	Along Ife Odan Road, Awe
		Oyo State
2.	Awe Micro Finance Bank	Along Iwo Road, Awe, Oyo
		State.
3.	Polaris Bank Plc	Federal College of Education
		(SP), Oyo
4.	Enterprises Bank Plc	Behind Federal College of
		Education (SP), Oyo.
5.	Karnel Mirco Finance Bank	Around Idi-Igba, Area, Oyo
	Plc	
6.	Kope Kope Micro Finance	Along Old Ibadan, Express
	Bank	Road, Fiditi, Oyo State.

LIST OF BANK IN AFIJIO LOCAL GOVERNMENT

LIST OF BANK IN OYO EAST LOCAL GOVERNMENT

S/N	Name	Address
1.	Zenith Bank Plc, Oyo	Around Akunlemu Area,
		Оуо
2	Stanbic Bank Plc, Oyo	Along Ogbomoso Rd.

		Kosobo, Oyo
3.	United Bank of African (UBA)	Along Ogbomoso Road,
		Odo Aro, Oyo
4.	Guaranty Trust Bank (GTB)	Owode Area, Oyo
5.	Bank of Agric (B.O.A)	Opp. Stadium, Durban
		Area, Oyo
6.	Advance Mirco Finance Bank	Owode Area, Oyo.

LIST OF BANK IN OYO WEST LOCAL GOVERNMENT

S/N	Name	Address
1.	First Bank Oyo 2	Owode Area, Oyo
2	Access Bank Plc	Owode Area, Oyo
3.	Union Bank Plc	Odo Eran Owode, Oyo
4.	Akesan Micro Finance Bank	Beside Tobacco Area,
		Owode, Oyo.

LIST OF BANK IN ATIBA LOCAL GOVERNMENT

S/N	Name	Address
1.	ECO Bank Plc	Along Ogbomoso Road,
		Ajegunle, Oyo
2.	First Bank Plc, Oyo 1	Asogo Area, Oyo
3.	Isale Oyo Micro Finance Bank	Sabo Area, Oyo

LIST OF BANK IN ISEYIN LOCAL GOVERNMENT

S/N	Name	Address
1.	Union Bank Plc	Beside IDGS Grammar
		School Barack Area, Iseyin
2	ECO Bank Plc	Along Isalu Road Iseyin,

		Oyo State.
3.	United Bank of African Plc	Beside Iseyin Local Govt.
	(UBA)	Secretariat, Iseyin
4.	First Bank Plc	Opposite Owonikoko
		Garage, iseyin, Oyo State.
5.	Ebedi Mirco Finace Bank	Opposite Aseyin Palace
		Iseyin, Oyo State.

LIST OF BANK IN ISEYIN

S/N	Name	Address
1.	Union Bank	Barack Area, Iseyin
2.	First Bank Nig. Plc	Custom Area, Iseyin
3.	ECO Bank Plc	Oja Eba, Area, Iseyin
4.	U.B.A. Bank	Oluwole Area, Iseyin

LIST OF BANK IN KAJOLA

S/N	Name	Address
1.	First Bank Nig. Plc	Town Hall, Area, Okeho

LIST OF BANK IN ITESIWAJU

S/N	Name	Address
1.	Ipapo Micro Fiance Bank	Market Square

IBARAPA ZONE

S/N	NAME	LOCATION
1.	Polaris Bank Plc, Eruwa	Opposite Obaseeki High
		School, Eruwa
2.	Union Bank Plc, Lanlate	Opposite Catholic Church,

		Lanlate.
3.	New Era Microfinance Bank,	Bolorunpelu Market Oke
	Lanlate	Otun, Lanlate.
4.	Excel Microfinance Bank,	General Hospital Road
	Eruwa	Sango, Eruwa
5.	Wema Bank Plc, Igboora	Opposite Methodist
		Church, Igboora
6.	Polaris Bank Plc, Igboora	Sagan-un Igboora
7.	Bank of Agriculture Igboora	Igboole, Igboora.
8.	Agric Bank, Igboora	Gbotikale, Igboora
9.	Seed Vest Microfinance	Igboole, Igboora
	Bank, Igboora.	
10.	Igangan Microfinance Bank,	Igangan Behind Police
	lgangan	station, Ibadan.
11.	Ayete Microfinance Bank,	Beside Police Station,
	Ayete	Ayete.
12.	Seap Mircofinance Bank Plc,	Opposite Old Garage,
	Igboora.	Igboora.

OGBOMOSO ZONE

S/N	NAME	LOCATION	
1.	First Bank	Takie Area, Ogbomoso	
2.	U.B.A Bank	Takie Area, Ogbomoso	
3	Polaris Bank	Apake Area, Ogbomoso	
4.	WEMA Bank	Apake Area, Ogbomoso	
5.	Access Bank	Apake Area, Ogbomoso	
6.	Oceanic Bank	Apake Area, Ogbomoso	
7.	Zenith Bank	Starlight, Sabo Area,	
		Ogbomoso	
8.	Heritage Bank	Takie Area, Ogbosomo	
9.	Diamond Bank	Takie Area, Ogbomoso	
10.	Stanbic IBTC Bank	Starlight/Sabo Area,	

		Oghamasa	
	070	Ogbomoso	
11.	GTBank	Opposite Baptist Seminar,	
		Ogbomoso	
12.	Union Bank	Opposite Baptist	
		Seminary, Ogbosomo	
13.	First Bank	Oko, Surulere Local	
		Government	
14.	First Bank	LAUTECH, Ogbomoso	
15.	UBA	LAUTECH, Ogbomoso	
16.	POLARIS Bank	LAUTECH, Ogbomoso	
17.	Zenith Bank	LAUTECH, Ogbomoso	
18.	GT Bank	LAUTECH, Ogbomoso	
19.	Olowolagba Micro Finance	Starlight, Sabo Area,	
	Bank	Ogbomoso	
20.	Caretaker Micro Finance	Caretaker Area,	
	Bank	Ogbomoso	
21.	Ologbon Micro Finance Bank	Ologbon Area, Ogbomoso	
22.	Lapo Micro Finance Bank	Caretaker Area,	
		Ogbomoso	
23.	Randa Alpha Micro Finance	Randa Area, Ogbomoso	
	Bank		
24.	Ajewole Micro Finance Bank	Sabo Area, Ogbomoso	
25.	Ikoyi-Ile Micro Finance Bank	Ikoyi-Ile, Oriire Local Govt.	
26.	Caretaker Micro Finance	Odo-Oba, Ogo-Oluwa	
	Bank (Cash office)	Local Govt.	
27.	Caretaker Micro Finance	Iresaadu, Surelere Local	
	Bank (Cash office)	Govt.	
L	()	1	

MINERAL RESOURCE IN THE STATE

S/N	Local Govt. Area	Mineral Resources
1	Afijio	Granite, Sand and Gravel
2	Akinyele	Gemstone, Granite, Sand & Gravel, Clay
3	Atiba	Granite, Gemstone, Sand, Gravel, Feldspar
4	Atisbo	Amethyst, Tantalite, Talc, Sapphire, Tourmaline, Gold, Amphibolites, Feldspar, Quartz, Bismuth, Agate, Morganite, Garnet
5.	Egbeda	Silimanite, Tourmaline, Kaolin, clay
6.	Ibadan N. East	Busy inhabited city, no prospecting or exploration work to discover mineral resources.
7.	lbadan North	
8.	Ibadan N.W	
9	Ibadan S. East	
10	Ibadan S. West	
11	Ibarapa Central	Aquamarine, Tourmaline, Sapphire, Tantalite, Ironstone

12	IbarapaEast	Aquamarine, Tourmaline, Sapphire, Tantalite
13.	Ibarapa North	Tantalite, Aquamarine, Tourmaline, Sapphire
14.	Iddo	Clay, Feldspar, Kaolin
15.	Irepo	Marble, Tantalite
16	lseyin	Gemstone, Granite, Talc, Sand, Gravel, Tantalite, Kaolin
17	Itesiwaju	Tantalite, Sapphire, Gemstone, Talc, Aquamarine, Gold, Tantalite, Amphibolites, Feldspar, Quartz, Bismuth, Agate, Cassiterite, Columbite, Morganite, Garnet
18.	Iwajowa	Gold, Tourmaline, Tantalite, Amphibolites, Feldspar, Quartz, Bismuth, Agate, Cassiterite, Sapphie, Morganite, Garnet
19.	Kajola	Syenite, Gemstone, Tantalite, Amphibolites, Talc
20.	Lagelu	Tantalite, Gemstone, Granite
21.	Ogbomosho North	Quartzites, Sand, Granite
22.	Ogbomosho South	Quartzites, Sand, Granite
23.	Ogo Oluwa	Iron Ore, Granite
24.	Olorunsogo	Marble, Gemstone, Granite,

		Tantalite, Amphibolites, Morganite
25.	Oluyole	Aquamarine, Garnet, Tourmaline, Silimanite, Granite, Kaolin, Sapphire
26.	Ona-Ara	Aquamarine, Garnet, Kaolin, Granite, Talc, Kaolin, Sapphire
27.	Orelope	Gemstone, Syenite, Gold, Morganite
28.	Ori-Ire	Marble, Granite, Gemstone
29.	Oyo East	Granite, Sand, Gravel, Quartzite, Talc
30.	Oyo West	Granite, Sand, Gravel, Quartzite, Tantalite, Talc
31.	Saki East	Aquamarine, Tourmaline, Syenite, Tantalite, Amphibolites, cassiterite, Columbite

SUMMARY OF MINERAL RESOURCES IN OYO STATE

1. Aquamarine

2. Agate

- 14. Ironstone
- 15. Kaolin
- 3. Amphibolites
- 4. Amethyst
- 5. Bismuth
- 6. Cassiterite
- 7. Columbite

- 16. Morganite
- 17. Marble
 - 18. Quartzite
- 19. Sapphire
- 20. Syenite

- 8. Feldspar 21. Silimanite 9. Garnet 10. Gemstone 11. Granite
- 12. Gravel 13. Gold

- 22. Tantalite
- 23.Tourmaline
- 24. Talc
- **INFORMATION, YOUTH AND SPORT**

MEDIA HOUSE

Television Stations

- 1. Nigerian Television Authority (NTA), Agodi, Ibadan (ZONAL STATION)
- 2. Broadcasting Corporation of Oyo State (BCOS), Orita-Basorun
- 3. Galaxy Television- Oke-are
- 4. MITV-Agodi
- 5. AIT Ibadan

Radio Stations

1. Federal Radio Corporation of Nigeria (FRCN)Oba Adebimpe Road -

- Splash 105.5 F.M Felele Ibadan 2.
- Star. 91.5 Agodi Ibadan 3.
- Amuludun 99.1 FM-Moniya 4.
- Diamond Radio 101.1 University of Ibadan 5.
- 6. Space 90.1 F.M Liberty Road
- 7. Pensioner FM 106.7, Agbarigo, Ibadam
- 8. Fresh 105.9 FM, Challenge, Ibadan
- 9. Lead City FM, Toll-Gate, Ibadan 89.9

- 10. Amutajero 92.5 FM, Kolapo Ishola Estate, Akobo Ibadan
- 11. Oluyole 98.5 FM, off Broadcasting Corporation of Oyo State
- 12. Ajilete 92.5 FM Gambari, Ogbomoso
- 13. Petals 102.3 FM, Bodija, Ibadan
- 14. Oke-Ogun FM 96.3, Alaga.
- 15. Radio Nigeria Amuludun FM 99.1, Moniya, Ibadan
- 16. Premier 93.5 FM, Dugbe, Ibadan
- 17. Lagelu 96.7 FM Felele, Ibadan
- 18. Jamz 100.1 FM, Felele Express, Ibadan.
- 19. Inspiration 100.5 FM, Idi-Ape, Ibadan.
- 20. Naija 102.7 FM Bodija, Ibadan
- 21. Life 106.3 FM
- 22. D beat 97.9 FM
- 23. Ray Power 95.1 FM, Cocoa House, Ibadan
- 24. 32 FM 94.9 Cocoa House, Ibadan
- 25. Thrill FM, Bodija Ibadan 103.9 Custom area, Ibadan.
- 26. Noble FM 107.1, Ologuneru, Ibadan.
- 27. Gravity FM, Igboho.
- 28. Parrot FM, Ogbomoso.

Newspapers

- 1. Nigeria Tribune, Imalefalafia, Oke-Padre
- 2. Punch Nigeria Limited, N6/79, Mokola
- 3. Guardian Newspaper, N6/76, Mokola
- 4. Vanguard Newspaper, Oke-padre
- 5. Champion Newspaper, Oke-Padre
- 6. This Day Newspaper
- 7. The Hope Newspaper
- 8. New Nigeria Newspaper

- 9. Standard Newspaper
- 10. Observer Newspaper
- 11. Nigeria Compass Newspaper
- 12. The News Magazine and PM News
- 13. PM Parrot Evening Newspaper and Parrot Xtra Magazine
- 14. The Pulse Magazine
- 15. Awareness Newspaper
- 16. Metropolitan Newspaper
- 17. Oke-Ogun Newspaper
- 18. Oodua Newspaper
- 19. National Pilot Newspaper
- 20. Alaroye Newspaper

21. Alore Ipinle Oyo State (Monthly Newspaper of Oyo State Ministry of Information and Orientation)

22. Agodi Newsletter (weekly Newsletter of Oyo State, Minisrtry of Information and Orientation

Media Ministry and Agency

- 1. Federal Ministry of information, Federal Secretariat, Ikolaba
- 2. Oyo State Ministry of Information
- 3. News Agency of Nigeria (NAN), Iyaganku
- 4. British Broadcasting Corporation (BBC)
- 5. Alore Ipinle Oyo State (Monthly Newspaper of Oyo State Ministry of Information and Orientation)

6. Agodi Newsletter (weekly Newsletter of Oyo State, Ministry of Information and Orientation

Sports and Stadium

Oyo State was the nucleus of sporting activities under the country's regional arrangement. It produced men and women of national and international status. The first national stadium named Liberty Stadium now Obafemi Awolowo Stadium located in Ibadan, the State Capital, was commissioned in 1959. The arena had been used for international and national competitions. It was, however, taken over in 1977 by the Federal Government.

The Lekan Salami Sports Complex Adamasingba, Ibadan has since been constructed as a replacement by the State Government.

LIST OF STADIA

- 1. Obafemi Awolowo Stadium, Ibadan
- 2. Lekan Salami Sport Complex, Adamasingba, Ibadan
- 3. Olubadan Stadium, Ibadan
- 4. Durbar Stadium, Oyo
- 5. Soun Stadium, Ogbomoso
- 6. Eleruwa Stadium, Eruwa.
- 7. There is Executive Gymnasium, at Mokola Hill, Ibadan.

OYO STATE MOTOR VEHICLE IDENTIFICATION CODE NUMBERS

S/N	LOCAL GO	CODE	
1.	Afijio	Jobele	JBL
2.	Akinyele	Moniya	MNY
3.	Atiba	Offa-Metta	FMT
4.	Atisbo	Tede	TDE
5.	Egbeda Egbeda		EGB

6.	Ibadan North	Bodija	BDJ
7.	Ibadan North East	lwo-road	AGG
8.	Ibadan North-West	Onireke	NRK
9.	Ibadan South-East	Маро	MAP
10.	Ibadan South-West	Ring-road	LUY
11.	Ibarapa Central	Igboora	GBR
12.	Ibarapa East	Eruwa	RUW
13.	Ibarapa North	Ayete	AYT
14.	Iddo	Iddo	DDA
15.	Irepo	Kisi	KSH
16.	Iseyin	Iseyin	SEY
17.	Itesiwaju	Ottu	TUT
18.	Iwajowa	lwere-lle	WEL
19.	Kajola	Okeho	KEH
20. Lagelu		Iyana-Offa	YNF
21. Ogbomoso North		Kinnira	KNH
22.	Ogbomoso South	Arowomole	AME
23.	Ogo-Oluwa	Ajaawa	AJW
24.	Oluyole	Idi-Ayunre	YRE
25.	Ona-Ara	Akanran	AKN
26.	Oorelope	Igboho	GBH
27.	Oriire	lkoyi-lle	ККҮ
28.	Olorunsogo	Igbetti	GBY
29.	Oyo East	Kosobo	YYY
30.	Oyo West	Ojongbodu	JND

31.	Saki East	Ago-Amodu	GMD
32.	Saki West	Saki	SHK
33.	Surulere	Iresadu	RSD

NAMES OF PAST GOVERNORS/ ADMINISTRATORS IN OYO STATE

YEAR	NAME	
1951-1959	Late Sir John Rankine	Last Colonial
		Governor
1951-54/55-	Late Chief Obafemi	Head of
60	Awolowo	Govt./Premier
1959-62/63-	Late Chief Samuel Ladoke	Premier
66	Akintola	
1960-1962	Late Sir Adesoji Aderemi	Governor
1962-1963	Late Chief (Dr.) Moses	Administrator
	Adekoyejo Majekodunmi	
1963-1966	Late Chief Odoleye	Governor
	Fadahunsi	
1966	Late Col. Francis	Military Governor
	Adekunle Fajuyi	
1966-1970	Late Major-General	Military Governor
	Adeyinka Adebayo (Rtd)	
1970-1975	Brig. Oluwole Rotimi (Rtd)	Military Governor

1975	Navy Capt. (late Rear- Admiral) Akin Aduwo (Rtd)	Military Governor
1976-1979	Brigadier David	Millitary
	Jemibewon	Administrator
1979-Sept	Col. Paul C. Tarfa	Millitary
'79		Administrator
1979-1982	Late Chief Bola Ige	Executive Governor
1982-1983	Dr. Omololu Olunloyo	Executive Governor
1984-1986	Major General Oladayo Popoola (RTD)	Millitary
1986-1988	Major General Adetunji Idowu Olurin (RTD)	Millitary
1990	Late Col. Sasaenia Adedeji Oresanya	Millitary
1991	Late Major General Abdul Karim Alabi Adisa	Millitary
1993	Late Chief Kolapo Olawuyi Ishola	Civillian
1994	Navy Captain Adetoye Oyetola Sode (RTD)	Millitary
1994 -1996	Late Col. Chinyere Ike Nwosu	Military

Col. Ahmed Usman	Military
AIG Amen Edore Oyakhire	Military
Late Alhaji Lamidi	Civillian
Onaolapo Adesina	
Senator(Dr.) Rasheed	Civillian
Adewolu Ladoja	
Otunba Christopher	Civillian
Adebayo Alao Alaka	
Senator Abiola Isiaq	Civilian
Ajimobi	
Engr. Oluseyi Abiodun	Civilian
Makinde	
	AIG Amen Edore Oyakhire Late Alhaji Lamidi Onaolapo Adesina Senator(Dr.) Rasheed Adewolu Ladoja Otunba Christopher Adebayo Alao Alaka Senator Abiola Isiaq Ajimobi Engr. Oluseyi Abiodun

LIST OF PAST HEAD OF SERVICE IN OLD AND NEW OYO STATE

S/N	NAME	STATUS	PERIOD	REMARKS
1	Chief S.O	HOS	1961-1966	Western
	Adebo.cmg			Region
2	DR Peter .T.	HOS	1966-1974	Western
	Odunosu			State
3	Chief Angustus	HOS	1974-1975	Western
	Adebayo			State
4	Engr C.S.O Akande	SSG/HOS	1975-1976	Western
				State

5	Chief TA Akinyele O D N	SSG /HOS	1976-1978	OLD OYO State
6	Chief M S Adigun .CON	SSG/HOS	1978-1980	OLD OYO State
7	Princess Tejumade Alakija .MFR	HOS	1980-1983	OLD OYO State
8	Chief M. A Adesinyan	HOS	1983-1984	OLD OYO State
9	Chief D A Abinusawa	SMG/HOS	1984-1985	OLD OYO State
10	Chief J.A Adedeji (mni)	SMG/HOS	186-1991	OLD OYO State
11	Prince S.G Adeleye 9mni)	SSG/HOS	1991-1992	NEW OYO State
12	Prince D.G Ladeji	SSG/HOS	1994-1995	NEW OYO State
13	Alh. S.O Oladapo	SSG/HOS	1995-1997	NEW OYO State
14	Chief Bisi Adesola (mni)	SSG/HOS	1997-1999	NEW OYO State
15	Prince S.G Laoye	HOS	1999-2005	NEW OYO
16	Mrs N.A Akinbode	HOS	2005-2007	NEW OYO
17	Mrs O.A Obileye	HOS	2007-2007	NEW OYO
18	Overseer E.O Okebukola	HOS	2007-2008	NEW OYO
19	Alhaja K.I Adeleke	HOS	2009-2011	NEW OYO

20	Alhaji T.O Aremu	HOS	2011-2014	NEW OYO
21	Mr W.A Eniade	HOS	2014 - 2018	NEW OYO
22	Mrs Ogunesan	HOS	2018-March	NEW OYO
	Hannah Omowumi		2019	
23	Mrs. Amidat	HOS	March 2019	NEW OYO
	Lolade Agboola		Till Date	



LIST OF RETIRED CHIEF JUDGES	TENURE
Honourable Justice T.A. Ayorinde (C J)	1991-1993
Honourable Justice Lekan Lajide (CJ)	1993-1995
Honourable Justice N.O. Adekola (CJ)	1995-2000
Honourable Justice M.O Adio (CJ)	2000-2001
Honourable Justice O.I. Olasunkanmi (CJ)	2001-2004
Honourable Justice R.G Oyetunde (ACJ)	2004-2005
Honourable Justice A.Adeniran (ACJ)	2005-2007
Honourable Justice J. O Ige (ACJ)	2007-2008
Honourable Justice B. O Adeniji (CJ)	2008-2014

LIST OF LOCAL GOVERNMENT AREAS AND LOCAL COUNCIL DEVELOPMENT AREAS IN OYO STATE

S/N	LGA/LCDA	HEADQUARTERS
1	Afijio	Jobele
2.	Afijio West LCDA	Ilora
3	Akinyele	Moniya
4	Akinyele South LCDA	Ikereku
5	Akinyele East LCDA	Igbo-Oloyin
6	Atiba	Offa-Meta
7	Soro LCDA	Oke-Isunwin
8	Atisbo	Tede
9	Atisbo South LCDA	Ago Are
10	Egbeda	Egbeda
11	Ajorosun LCDA	Olodo
12	Ibadan North	Agodi Gate
13	Are Latosa LCDA	Samonda
14	Irepodun LCDA	Ijokodo
15	Ibadan North-East	Iwo Road
16	Ibadan East LCDA	Agugu
17	Ibadan North West	Onireke
18	Oke Badan North LCDA	Eleyele
19	Ibadan South East	Маро
20	Ibadan South LCDA	Scout Camp
21	Ibadan South West	Oluyole
22	Ibadan West LCDA	Alesinloye
23	Ibarapa Central	Igboora
24	Ibarapa East	Eruwa
25	Ibarapa North East LCDA	Lanlate
26	Ibarapa North	Ayete

27	Ibarapa North West LCDA	Igangaan
28	Iddo	Iddo
29	Omi Apata LCDA	Omi Adio
30	Irepo	Kisi
31	Iseyin	Iseyin
32	Iseyin South LCDA	Koso
33	Araromi LCDA	Ado Awaye
34	Itesiwaju	Otu
35	Iwajowa	Iwere lle
36	Iganna LCDA	Iganna
37	Kajola	Okeho
38	Iwa LCDA	llero
39	Lagelu	Iyana Offa
40	Lagelu West LCDA	Olorunda Abaa
41	Lagelu North	Oyedeji
42	Ogbomoso North	Kinira
43	Ogbomoso South	Arowowomole
44	Ogbomoso Central LCDA	Oja Igbo
45	Ogbomoso South West	Ajegunle Ibapon
46	Ogo Oluwa	Ajaawa
47	Ogo Oluwa West LCDA	Odo - Oba
48	Olorunsogo	Igbeti
49	Oluyole	Idi Ayunre
50	Akorede LCDA	Olode
51	Ona Ara	Akanran
52	Inukan LCDA	Ajia
53	Oorelope	Igboho
54	Oriire	Ikoyi Ile
55	Oriire South LCDA	Ahoro Dada
56	Oriire North LCDA	Olokoto
57	Oyo East	Kosobo

58	Oyo South East LCDA	Apaara Oyo
59	Oyo West	Ojongbodu
60	OyO South West LCDA	Akeetan
61	Saki East	Ago Amodu
62	Ifeloju LCDA	Ogboro
63	Saki West	Saki
64	Asabari LCDA	Kinnikinni
65	Wewe LCDA	Idi Araba
66	Surulere	Iresaadu
67	Surulere North LCDA	Orile Igbon
68	Surulere South LCDA	Oko



WAEC result in the last fourteen (14) years ANALYSIS FOR PUBLIC AND PRIVATE SCHOOLS:

S/N	Year	No. Of	No. Of Candidate	Performance
		Candidates	With 5 Credits	Percentage
			Including English	
			And Maths	
1	1999	54,232	2,386	4.40%
2	2000	70,806	2,543	3.59%
3	2001	79,545	6,922	8.70%
4	2002	61,930	4,294	6.93%
5	2003	55,688	3,417	6.13%
6	2004	60,052	5,511	6.17%
7	2005	55,203	4,358	7.89%
8	2006	52,534	5,463	10.40%
9	2007	58,504	3,606	6.16%
10	2008	61,332	5,608	9.14%
11	2009	60,444	7,204	11.92%

12	2010	65,330	8,757	13.40%
13	2011	72,559	12,314	16.97%
14	2012	75,179	16,049	21.35%
15	2013	74,319	16,197	21.79%
16	2014	77,685	14,904	19.19%
17	2015	78,897	17,051	21.61%

TERTIARY INSTITUTIONS IN OYO STATE

City	Institution	Туре
Ibadan	University of Ibadan	University
Ibadan	Lead City University	University
Ibadan	Kola Daisi University	University
Ibadan	Technical University	University
Ibadan	Dominical University	University
Ibadan	Dominion University	University
Ibadan	Precious Stone Unversity	University
	Ladoke Akintola University of	
Ogbomoso	Technology	University
Оуо	Ajayi Crowther University, Oyo	University
Ibadan	The Polytechnic, Ibadan	Polytechnic
Igboora	College of Agric. Igboora	College
Saki	The Oke-ogun polytechnic, Saki	Polytechnic
Eruwa	The Ibarapa Polytechnic, Eruwa	Polytechnic
	Emmanuel Alayande College of	
Оуо	Education, Oyo	College
Ibadan	Ibadan City Polytechnic	Polytechnic
	Mufulanihun College of	
Ibadan	Education	College
Ibadan	Al-Ibadan College of Education	College
Lanlate	College of Education, Lanlate	College

	Oyo State College of Nursing	
Ibadan	and Midwivery	College
	College of Health Science and	
Ibadan	Technology, Eleyele, Ibadan	College
Ibadan	Federal Cooperative College	College
Оуо	Cooperative College	College
	Federal College of Animal	
Ibadan	production and Technology	College
Ibadan	Federal College of Agriculture	College
	Institute of Agriculture and	
Ibadan	Research Institute	College
Ibadan	National Open University	University
	Federal College of Education	
Оуо	(special)	College
Оуо	ATIBA University	University
Оуо	Federal School of Survey	University

PUBLIC AND PRIVATE EDUCATIONAL INSTITUTIONS CLASSIFIED BY LOCAL GOVERNMENT

S/N	LGA	Public Pry Sch	Private Nur & Pry School	Normad ic Pry School	Public Sec. Sch.	Pri. Sec. Sch
1	Afijio	69	42	0	17	12
2	Akinyele	123	261	0	36	78
3	Atiba	72	87	0	16	21
4	Atisbo	57	19	12	12	6
5	Egbeda	76	272	0	30	122

				-									
6	Ibadan north	73	255	0	42	60	25	Oluyole	110	208	0	30	104
	Ibadan				34		26	Ona-ara	102	75	0	33	34
7	north east	72	200	0		28	27	Oorelope	66	15	28	8	10
8	Ibadan north west	40	86	0	13	19	28	Oriire	127	41	4	18	11
9	Ibadan south east	62	231	0	40	41	29	Oyo east	27	64	0	11	16
	Ibadan				36		30	Oyo west	39	57	0	11	28
10	south west	86	214	0	50	80	31	Saki east	71	23	20	11	10
11	Ibarapa central	63	32	12	11	8	32	Saki west	105	72	20	21	30
12	Ibarapa east	62	55	15	11	13	33	Surulere	109	26	0	24	19
13	lbarapa north	73	25	24	8	10		TOTAL	2409	3276	245	640	1022
14	Ido	76	271	0	26	73	Pub	lic and Private I	ducation	al Institut	ions by Lo	cal Gov	ernment
15	Irepo	68	20	43	6	10	S/N	Local Government	science sch	sch of agric	colleg tec		pub. college of educ
16	Iseyin	137	75	25	23	12	1	AFIJIO	0	0	0		0
17	Itesiwaju	70	17										
	···· · j ·		1 1/1	13	11	5	2	AKINYELE	1	0	0		0
10	1		17	13			2 3	AKINYELE ATIBA	1	0	0		0
18	Iwajowa	61	17	11	9	5 2	3 4	ATIBA ATISBO		0	0		1 0
18 19	lwajowa Kajola						3 4 5	ATIBA ATISBO EGBEDA	1 0 0	0 0 0	0 0 0		1 0 0
	Kajola	61	10	11	9	2	3 4	ATIBA ATISBO EGBEDA IBADAN NORTH	1	0	0		1 0
19 20	Kajola Lagelu	61 67 82	10 37 183	11 8 0	9 17 26	2 15 56	3 4 5	ATIBA ATISBO EGBEDA IBADAN NORTH IBADAN NORTH	1 0 0	0 0 0	0 0 0		1 0 0
19	Kajola Lagelu Ogbomoso north	61 67	10 37	11 8	9 17 26 16	2 15	3 4 5 6	ATIBA ATISBO EGBEDA IBADAN NORTH IBADAN NORTH EAST IBADAN NORTH	1 0 0 0	0 0 0 0	0 0 0 0		1 0 0 0
19 20	Kajola Lagelu Ogbomoso	61 67 82	10 37 183	11 8 0	9 17 26	2 15 56	3 4 5 6 7	ATIBA ATISBO EGBEDA IBADAN NORTH IBADAN NORTH EAST	1 0 0 0 0	0 0 0 0	0 0 0 0 0		1 0 0 0 1
19 20 21	Kajola Lagelu Ogbomoso north Ogbomoso	61 67 82 28	10 37 183 169	11 8 0 0	9 17 26 16	2 15 56 45	3 4 5 6 7 8	ATIBA ATISBO EGBEDA IBADAN NORTH IBADAN NORTH EAST IBADAN NORTH WEST IBADAN SOUTH	1 0 0 0 0 0	0 0 0 0 0	0 0 0 0 0 0		1 0 0 1 0

11	IBARAPA CENTRAL	1	1	0	0	1
12	IBARAPA EAST	0	0	0	0	
13	IBARAPA NORTH	0	0	0	0	LOCA
14	IDO	0	0	0	0	GOV
15	IREPO	0	0	0	0	Afijio
16	ISEYIN	0	0	1	0	Akinyele
17	ITESIWAJU	0	0	0	0	Atiba Atisbo
18	IWAJOWA	0	0	0	0	Egbeda
19	KAJOLA	1	0	0	0	Ibadan
20	LAGELU	1	0	0	0	North Ibadan
21	OGBOMOSO NORTH	1	0	0	0	North-Ea Ibadan North-W
22	OGBOMOSO SOUTH	0	0	1	0	Ibadan South-E
23	OGO-OLUWA	0	0	0	0	Ibadan South-W
24	OLORUNSOGO	0	0	0	0	Ibarapa
25	OLUYOLE	0	0	0	0	Central Ibarapa
26	ONA-ARA	0	0	0	0	East
27	OORELOPE	0	0	0	0	Ibarapa North
28	ORIIRE	0	0	0	0	Ido
29	OYO EAST	0	0	1	0	Irepo
30	OYO WEST	0	0	0	0	Iseyin Itesiwaju
31	SAKI EAST	0	0	0	0	Iwajowa
32	SAKI WEST	0	0	1	0	Kajola
33	SURULERE	0	0	0	0	Lagelu Ogbomo
55	TOTAL	8	1	5	2	North Ogbomo

NUMBER OF HEALTH FACILITIES BY LGA'S AND OWNERSHIP IN OYO STATE 2015

LOCAL GOVT	FEDERAL GOVT	STATE GOVT	LOCAL GOVT	PRIVATE	TOTAL
Afijio		2	25	7	34
Akinyele	1	4	33	27	65
Atiba			17	10	27
Atisbo		2	22	3	27
Egbeda	1	1	23	40	65
Ibadan					
North	2	6	13	20	41
Ibadan North-East		3	24	25	52
Ibadan		-			
North-West	2	3	11	21	37
Ibadan					
South-East			16	17	33
Ibadan		0	22	10	40
South-West		9	22	18	49
Ibarapa Central		1	15	5	21
Ibarapa					
East		3	19	6	28
Ibarapa					4.0
North		1	14	3	18
ldo			24	27	51
Irepo		1	17	7	25
Iseyin		3	28	23	54
Itesiwaju		1	16	1	18
Iwajowa		2	22	2	26
Kajola		1	15	10	26
Lagelu	3	2	28	31	64
Ogbomosho					
North		1	13	33	47
Ogbomosho		2	13	13	28

South					
Ogo-Oluwa			25	4	29
Olorunsogo		1	22	8	31
Oluyole		1	15	9	25
Ona-Ara			21	40	61
Oorelope		1	14	7	22
Oriire		1	34	10	45
Oyo East		2	23	14	39
Oyo West			16	12	28
Saki East	1	2	13	5	21
Saki West		2	32	32	66
Surulere		1	27	9	37
Total	10	59	672	499	1240

Source: Oyo State Bureau of Statistics (DS&ES) with Oyo State Ministry of Health, Secretariat Ibadan.

NAME OF CURRENT COMMISSIONER IN OYO STATE WITH THEIR PORTFOLIO

S/N	NAME	PORTFOLIO
1	MR AKINOLA OJO	MINISTRY OF FINANCE
2	HON. BARR NIYI	MINISTRY OF BUDGET AND
	FARINTO	PLANNING
3	BARRISTER SUNKANMI	MINISTRY OF EDUCATION,
	OLALEYE	SCIENCE & TECHNOLOGY
4	ALHAJA FAOSAT JOKE	MINISTRY OF WOMEN
	SANNI	AFFAIRS AND SOCIAL
		INCLUSION

MRS FUNMI ORISADEYI	MINISTRY OF LOCAL
	GOVERNMENT AND
	CHIEFTANCY MATTER
MR NIYI ADEBISI	MINISTRY OF COMMERCE
HON. MUYIWA JACOB	MINISTRY OF AGRICULTURE
OJEKUNLE	AND NATURAL RESOURCES
MR SEUN FAKOREDE	MINISTRY OF YOUTH AND
	SPORT
PROF. RAPHAEL AFONJA	MINISTRY OF WORKS,
	INFRASTRUCTURE AND
	TRANSPORTATION
MR RAHMAN	MINISTRY OF LAND
ABDULRAHEEM	
RT. HON. KEHINDE	MINSTRY OF ENVIRONMENT,
AYOOLA	WATER & RESOURCES
DR. WASIU	MINISTRY OF INFORMATION,
OLATUNBOSIN	CULTURE AND TOURISM
PROF. OYELOWO	ANTONEY GENERAL &
OYEWO	HONOURABLE
	COMMISSIONER FOR JUSTICE
DR. VICTOR BASHIR	MINISTRY OF HEALTH
BELLO	
BARRS. TEMI ASAMU	MINISTRY FOR ENERGY
CHIEF BAYO LAWAL	SPECIAL DUTIES
PROF. DAUD KEHINDE	MINISTRY OF
SANGODOYIN	ESTABLISHMENTS
	MR NIYI ADEBISI HON. MUYIWA JACOB OJEKUNLE MR SEUN FAKOREDE PROF. RAPHAEL AFONJA MR RAHMAN ABDULRAHEEM RT. HON. KEHINDE AYOOLA DR. WASIU OLATUNBOSIN PROF. OYELOWO OYEWO DR. VICTOR BASHIR BELLO BARRS. TEMI ASAMU CHIEF BAYO LAWAL PROF. DAUD KEHINDE

OYO STATE OWNED HEALTH FACILITIES HOSPITAL, CLINICS, HEALTH INSTITUTIONS, MEDICAL CENTRES, EMERGENCY/CASUAL CENTRES

LGAS	FACILITIES	LOCATION	BEDS	FACILITY- TYPE
Afijio	Ilora General Hospital, Ilora	llora	26	General
	Fiditi General Hospital, Fiditi	Fiditi	20	General
Akinyele	General Hospital	Moniya	20	General
	Dental Centre Moniya	Moniya	20	Dental Centre
	Cottage Hospital	Igbo Oloyin		Clinic
	School For Handicapped Clinic	Akinyele		Clinic
Atiba	Nill			
Atisbo	Tede General Hospital	Tede	30	General
	Ago Are General Hospital	Ago Are	23	General
Egbeda	Kasumu Ajia General Hospital	Kasumu-Ajia	20	General
Ibadan North	Adeoyo Teaching Hospital	Adeoyo- Yemetu	278	Tertiary

	Secretariat Medical Clinic	Secretariat, Ibadan	6	Clinic
	Oyo State Medical Diagnostic Centre	Total Garden	4	Clinic
	Government House Clinic	Agodi	4	Clinic
	House Of Assembly Clinic	Secretariat	2	Clinic
	Health Is Wealth	Agodi	10	Clinic
lbadan North East	Aremo St.Peter's General Hospital	Aremo	39	General
	Dental Centre Aremo	Aremo		Dental Centre
	B.C.O.S. Clinic	Bashorun	2	Clinic
Ibadan North West	Jericho Nursing Home	Jericho	32	General
	Collegeof Nursing Clinic,Eleyele	Eleyele,Ibad an	2	Clinic
	College Of Hygiene Clinic.Eleyele	Eleyele	2	Clinic
	Dental Centre, Dugbe	Dugbe		

Ibadan	Nill			
South East				
Ibadan South West	Cholera Unit Clinic	Jericho	27	Clinic
South west				
	Dentre Centre Jericho	Apata		
	Government Chest Hospital	Jericho	24	Specialist
	Jericho Specialist Hospital	Jericho	30	Specialist
	Ring Road State Hospital	Off Ring Road	274	State
	Oni Memorial General Hospital	Ring Road	63	Specialist
	MaternalΧ ld Health Unit	Apata	45	General
	Orthopedic Rehabilitation Center	Ring Road		Clinic
	Maxillofacial Unit	Ring Road	20	Dental Centre
Ibarapa Central	General Hospital Igbo- Ora	Igboora	46	General
Ibarapa East	Eruwa General Hospital	Eruwa	48	General
	Dentre Centre, Eruwa	Eruwa		Dental Centre

	Lanlate General Hospital	Lanlate	20	General
lbarapa North	Ayete General Hospital	Ayete	20	General
Iddo	Nill	Оуо	Nill	Nill
Irepo	Kisi General Hospital	Kishi	40	General
Iseyin	lseyin General Hospital	lseyin	20	General
	Ado Awaye General Hospital	Ado- Awaye	36	General
	Dental Center	Iseyin		Dental Centre
Itesiwaju	General Hospital,Okak a	Okaka	20	General
Iwajowa	lganna General Hospital	lganna	20	General
	lwere-lle General Hospital	lwere-lle	20	General
Kajola	Okeho General Hospital	Okeho	60	General
Lagelu	Kutayi General Hospital	Kutayi	20	General

	Lagun General Hospital	Lagun	20	General
	Olodo Isolation Centre	Olodo	100	Centre
Ogbomoso North	Lautech Teaching Hospital	Ogbomoso		Tertiary
Ogbomoso South	State Hospital, Ogbomoso	Arowomole	93	State
	Dental Center, Ogbomoso	Ogbomoso		Dental Centre
Ogo Oluwa	Nill			
Olorunsogo	Igbeti General Hospital	lgbeti	56	General
Oluyole	Orile Odo General Hospital	Orile Odo	20	General
Ona Ara	Nill			
Oorelope	lgboho General Hospital	lgboho	30	General
Oriire	lkoyi-lle General Hospital	lkoyi-lle	20	General
Oyo East	State Hospital, Oyo	Araromi, Oyo	160	State

	Dentre Centre Oyo	Оуо		Dental Centre
Oyo West	Nill	Оуо		
Saki East	Ago Amodu General Hospital	Ago-Amodu	20	General
	Sepeteri General Hospital	Sepeteri	20	General
Saki West	Saki State Hospital	Beside Police Station	48	State
	Dental Centre, Saki	Saki		Dental Centre
Surulere	Iresaadu General Hospital	Iresa-Adu	20	General

LANDS AND HOUSING LIST OF SITES, LANDS AND BUILDINGS AVAILABLE IN THE STATE

LIST OF GRAs IN IBADAN

- 1. Agodi GRA, Agodi.
- 2. Iyaganku GRA , Iyaganku.
- 3. Jericho GRA, Jericho.
- 4. Onireke Links and Commercial Reservation Areas, Onireke.

- 5. Jericho Hill GRA along Aleshinloye Market Road and Beside FRIN
- 6. Aleshinloye GRA Forest Hill Estate, Behind Aleshinloye Market and Beside FRIN
- 7. Alalubosa GRA, Alalubosa
- 8. Ring Road GRA, Ring Road
- 9. Onireke Residential Layout along Sabo- Dugbe Road Agbaringo Road.
- 10. Mokola Residential Layout, Mokola Oke Itunu Area.
- 11. Apete GRA, Along Awootan Akufo Road, Apete.
- 12. Apata GRA, Behind Queen School Apata.
- 13. Kolapo Ishola GRA along Monotan Iwo Road, Ibadan.
- 14. Samonda GRA on old Airport/Aerodrome Site, Samonda.
- 15. Old Allocatable Plots and Temidire Market.
- 16. Sango Samonda, Ifokodo Educational Zone, Sango, Samonda Ijokodo Area.

LIST OF GRA'S OUTSIDE IBADAN

- Oyo GRA: Along Old Oyo Ogbomosho Road off Aare Road. Oyo.
- Ogbomosho GRA: Along Ilorin Ogbomosho Express way, Ogbomosho.
- Saki GRA's: (i) Along Saka Oje Owode Road, Saki. (ii) Around OYSADEP Sports Complex Area, Saki.

NAME OF MDA: OYO STATE HOUSING CORPORATION, IBADAN

PROFILE OF STATE-OWNED INVESTMENT ASSETS

S/N	ESTATE NAME	DATE OF ACQUISITION
1.	Bodija Estate Ibadan	Land Acquisition – 1958
2.	Basorun Estate Ibadan	Land Acquisition – 1976
3.	Olubadan Estate Estate Ibadan	Land Acquisition – 1976
4.	Owode Estate Ibadan	Land Acquisition – Acquired in 1974 by Federal Govt. but Transferred to Oyo State Housing Corporation in 1976
5.	Ajoda New Town Estate, Ibadan	Land Acquisition – 1976
6.	Km.22, Iwo Road Estate, Ibadan	Land Acquisition – 1989 Capital Outlay –
7.	Bode Thomas Estate, Oyo	Land Acquisition – 1980
8.	Ojongbodu Estate, Oyo	Land Acquisition – 1980
9.	Ajilete Estate,	Land Acquisition – 1980

	Ogbomoso	
10.	Iseyin Estate, Iseyin	Land Acquisition/Donated by Indigene – 1980
11.	Saki Estate, Saki	Land Acquisition/Donated by Indigene – 1980
12.	Okeho Estate, Okeho	Land Acquisition/Donated by Indigene – 1980
13.	Okaka Estate, Okaka	Land Acquisition/Donated by Indigene – 1980
14.	Igbo-Ora Estate, Igbo-Ora	Land Acquisition/Donated by Indigene – 1980
15.	Eruwa Estate Eruwa	Land Acquisition/Donated by Indigene – 1980
16.	Lanlate Estate, Lanlate	Land Acquisition/Donated by Indigene – 1980
17.	Iganna Estate Iganna	Land Acquisition/Donated by Indigene – 1980
18.	Igboho Estate, Igboho	Land Acquisition/Donated by Indigene – 1980
19.	Igbeti Estate, Igbeti	Land Acquisition/Donated by Indigene – 1980
20.	Kishi Estate, Kishi	Land Acquisition/Donated by Indigene – 1980

21.	Ago Are Estate, Ago	Land Acquisition/Donated by
	Are	Indigene – 1980
22.	Agbowo Shopping	Land Acquisition – 1976
	Complex	Year of operation - 1984

FLOOD EVENTS IN IBADAN CITY

Date	Rainfall (mm)	Estimated	Estimated Loss	
		Damage to		
		Properties (N)		
27-28/8/1963	258	Tens thousand	At least 2	
		of Naira	persons	
14/5/1969	187	Tens thousand	At least 2	
		of Naira	persons	
1973 undated	unknown	More than	3	
		100,000		
20/4/1978	126	Over 2,000,000	At least 2	
			person	
31/8/1980	274	More than	More than 500	
		300,000,000.00	persons with	
			over 50,000	
			displaced	
April 1997	151	-	-	
26/8/2011	187.5	Over 30 billion	Over 100	

Source Agbola etal 2012²



INFRASTRUCTURE SEWAGE

Types of Sewage Treatment Available

- 1. Conventional activated sludge process
- 2. Contact Stabilization activated sludge process
- 3. High purity activated sludge process

Sewage Handling in the State

- 1. Total sewage processing capacity in the state (annual) 120,000.00 MT
- Total Sewage capacity utilization degree (annual) 85,000.00 MT
- 3. Daily sewage processing capacity 10,000.00 MT
- 4. Daily capacity utilization degree 7,083.3333MT

Cost of Sewage Processing

- Sewage processing cost for industries/companies \$657,894.737
- 2. Sewage processing cost for households \$131.579.947 per trip by private evacuation.

	LIST OF ALL NON-HARZADOOS SOLID WASTL				
S/No	Site Name	Size	Geo-Coordinates		
		(Square			
		Meters)			
1.	Awotan	20.259	42205N.156°.51 ¹		
		Hectares			
2.	Lapite	9.66	42176N.87 [°] 47 ¹		
		Hectares			
3.	Aba-Eku	9.34	30755N. 73 [°] 18 ¹		
		Hectares			

LIST OF ALL NON-HARZADOUS SOLID WASTE

4.	Ajakanga	10.034	2989N. 33 [°] 17 ¹
		Hectares	

LIST OF ALL HARZADOUS SOLID WASTE DISPOSAL SITES

S/No	Site Name	Size (Square Meters)	Geo-Coordinates
1.	Ajakanga	10.034 Hectares	2989N.33° 17 ¹

HARZADOUS WASTE TRANSPORT COMPANY

S/No	Name of company	Type of handling services offered	Regular waste	Technological waste	Harzadou s waste
1.	ULK Strategic	Medical Waste	3,500MT	1,500MT	5,000 Tonnes
2.	Metro Politan Service	Chemical materia	2,750MT	1,250MT	4,500 Tonnes
3.	Alluvia Unique	Phamaceuti cal Waste	4,500MT	1,750MT	3,000 Tonnes
4.	Alpha Skin	Chemica Material	15,000M T	5,000MT	20,000 Tonnes
5.	Mega Emolad	Chemical Material	3,715MT	1,350MT	2,500 Tonnes
6.	Everest Dayton Ltd	Chemical Material	3,500MT	700MT	1,200 Tonnes
7.	Bukol Nig. Ltd.		6,500MT	2,200MT	3,500 Tonnes
8.	Addwest Midlands		3,700MT	850MT	300 Tonnes
9.	Abbey		4,500MT	2,300MT	500

	Nigeria			Tonnes
10.	U.I Venture	7,750MT	2,750MT	5,000
				Tonnes

LIST OF SEWAGE TREATMENT FACILITIES

S/No	Full Name of Sewage Treatment Facility	Types of Sewage Treatmet Offered	Certificate cautions/quality Standards Adopted	Daily Processing Capacity Average Capacity Utilisation	Average Fees per Litre (US \$)
1.	University College (UCH) Sewage Treatment Plant	Activated sludge plant (ASP)	1509001	10,000/ 5,000MT	200
2.	IITA Institute of Tropical Agriculture	Chemical Material	1509001	7,500/ 3,250MT	158